

Ann	

04777 - 2016 Transit Expansion

05324 - Service between SouthWest Transit service area and the Mall of America

Regional Solicitation - Transit and TDM Projects

Status: Submitted

Submitted Date: 07/15/2016 1:44 PM

## **Primary Contact**

Name:\*

Mr. Charlie Pinnell Cochrane

Salutation First Name Middle Name Last Name

Title: Associate Transit Planner

**Department:** 

Email: ccochrane@swtransit.org

Address: 13500 Technology Drive

Eden Prairie Minnesota 55344

City State/Province Postal Code/Zip

Phone:\* 952-949-2287 130
Phone Ext.

Fax: 952-949-2287

What Grant Programs are you most interested in? Regional Solicitation - Transit and TDM Projects

## **Organization Information**

Name: SouthWest Transit

Jurisdictional Agency (if different):

	Type:

**Organization Website:** 

Address:

Suburban Transit Provider

swtransit.org

14405 West 62nd Street

Eden Prairie

City

Multiple

Minnesota State/Province

55346

Postal Code/Zip

County:

Fax:

Phone:\*

952-974-7997

952-974-3110

Fxt

**PeopleSoft Vendor Number** 

## **Project Information**

**Project Name** 

**Primary County where the Project is Located** 

Jurisdictional Agency (If Different than the Applicant):

Brief Project Description (Limit 2,800 characters; approximately 400 words)

Include location, road name/functional class, type of improvement, etc.

TIP Description Guidance (will be used in TIP if the project is selected for funding)

**Project Length (Miles)** 

Fixed Route Service between SouthWest Transit Service Area and 494 Corridor

Hennepin

SouthWest Transit intends to operate a connector service between Eden Prairie, the Mall of America (MOA), and the Golden Triangle. This service will provide half hour frequencies in either direction all day (5:00am-7:00pm) Monday through Saturday and will connect the SWT service area with numerous employment areas that exist along the 494 corridor including Mall of America, the intersections adjacent to 494/100, 494/France Ave., and 494/Penn Ave, and the Golden Triangle. To operate said service, SWT is requesting funds for the acquisition of eight 35-40 foot cut away vehicles.

**CMAQ** 

35.0

## **Project Funding**

Are you applying for funds from another source(s) to implement

this project?

Yes

If yes, please identify the source(s) Regional Transit Capital (RTC)

**Federal Amount** \$5,603,504.80

Match Amount \$1,400,876.20

Minimum of 20% of project total

**Project Total** \$7,004,381.20

Match Percentage 20.0%

Minimum of 20%

Compute the match percentage by dividing the match amount by the project total

**Source of Match Funds** 

RTC, SWT Commission Funds (MVST/RAMVST, Reserves outside of Met Council Operating Reserves Target, Saving from service reductions related to SWLRT project).

A minimum of 20% of the total project cost must come from non-federal sources; additional match funds over the 20% minimum can come from other federal sources

#### **Preferred Program Year**

Select one: 2018

For TDM projects, select 2018 or 2019. For Roadway, Transit, or Trail/Pedestrian projects, select 2020 or 2021.

Additional Program Years: 2017, 2018, 2019

Select all years that are feasible if funding in an earlier year becomes available.

## **Specific Roadway Elements**

CONSTRUCTION PROJECT ELEMENTS/COST ESTIMATES	Cost
Mobilization (approx. 5% of total cost)	\$0.00
Removals (approx. 5% of total cost)	\$0.00
Roadway (grading, borrow, etc.)	\$0.00
Roadway (aggregates and paving)	\$0.00
Subgrade Correction (muck)	\$0.00
Storm Sewer	\$0.00
Ponds	\$0.00
Concrete Items (curb & gutter, sidewalks, median barriers)	\$0.00
Traffic Control	\$0.00
Striping	\$0.00
Signing	\$0.00
Lighting	\$0.00
Turf - Erosion & Landscaping	\$0.00

Bridge	\$0.00
Retaining Walls	\$0.00
Noise Wall (do not include in cost effectiveness measure)	\$0.00
Traffic Signals	\$0.00
Wetland Mitigation	\$0.00
Other Natural and Cultural Resource Protection	\$0.00
RR Crossing	\$0.00
Roadway Contingencies	\$0.00
Other Roadway Elements	\$0.00
Totals	\$0.00
Specific Bicycle and Pedestrian Elements	
CONSTRUCTION PROJECT ELEMENTS/COST	
ESTIMATES	Cost
Path/Trail Construction	\$0.00
Sidewalk Construction	\$0.00
On-Street Bicycle Facility Construction	\$0.00
Right-of-Way	\$0.00
Pedestrian Curb Ramps (ADA)	\$0.00
Crossing Aids (e.g., Audible Pedestrian Signals, HAWK)	\$0.00
Pedestrian-scale Lighting	\$0.00
Streetscaping	\$0.00
Wayfinding	\$0.00
Bicycle and Pedestrian Contingencies	\$0.00
Other Bicycle and Pedestrian Elements	\$0.00
Totals	\$0.00
Specific Transit and TDM Elements	
CONSTRUCTION PROJECT ELEMENTS/COST ESTIMATES	Cost
Fixed Guideway Elements	\$0.00
Stations, Stops, and Terminals	\$0.00

\$0.00

\$0.00

Support Facilities

fare collection, etc.)

Transit Systems (e.g. communications, signals, controls,

 Vehicles
 \$1,600,000.00

 Contingencies
 \$0.00

 Right-of-Way
 \$0.00

 Other Transit and TDM Elements
 \$0.00

 Totals
 \$1,600,000.00

## **Transit Operating Costs**

Number of Platform hours 40032.45

Cost Per Platform hour (full loaded Cost) \$135.00

**Substotal** \$5,404,380.75

Other Costs - Administration, Overhead, etc. \$0.00

#### **Totals**

 Total Cost
 \$7,004,381.00

 Construction Cost Total
 \$1,600,000.00

 Transit Operating Cost Total
 \$5,404,381.00

## **Project Information-Transit and TDM**

County, City, or Lead Agency SouthWest Transit

Zip Code where Majority of Work is Being Performed 55344

(Approximate) Begin Construction Date

(Approximate) End Construction Date

Name of Park and Ride or Transit Station: SouthWest Station, Eden Prairie

i.e., MAPLE GROVE TRANSIT STATION

TERMINI:(Termini listed must be within 0.3 miles of any work)

From: 13500 Technology Drive, Eden Prairie, MN 55344

(Intersection or Address)

(Intersection or Address) 60 E Broadway, Bloomington, MN 55425

DO NOT INCLUDE LEGAL DESCRIPTION

Or At:

**Primary Types of Work** 

Examples: GRADE, AGG BASE, BIT BASE, BIT SURF, SIDEWALK, CURB AND GUTTER, STORM SEWER, SIGNALS, LIGHTING, GUARDRAIL, BIKE PATH, PED RAMPS, PARK AND RIDE, ETC.

## **Requirements - All Projects**

### **All Projects**

1. The project must be consistent with the goals and policies in these adopted regional plans: Thrive MSP 2040 (2014), the 2040 Transportation Policy Plan, the 2040 Regional Parks Policy Plan (2015), and the 2040 Water Resources Policy Plan (2015).

Check the box to indicate that the project meets this requirement. Yes

2. The project must be consistent with the 2040 Transportation Policy Plan. Reference the 2040 Transportation Plan objectives and strategies that relate to the project.

Listed below are strategies from the 2040 Transportation Policy Plan that relate to the proposed project.

- Reducing congestion
- Improving efficiency and reliability
- Creating environmental sustainability,

List the goals, objectives, strategies, and associated pages:

Goals

- A. Transportation System Stewardship (2.17)
- C. Access to Destinations (2.24)
- D. Competitive Economy (2.38)
- E. Healthy Environment (2.42)

3. The project or the transportation problem/need that the project addresses must be in a local planning or programming document. Reference the name of the appropriate comprehensive plan, regional/statewide plan, capital improvement program, corridor study document [studies on trunk highway must be approved by the Minnesota Department of Transportation and the Metropolitan Council], or other official plan or program of the applicant agency [includes Safe Routes to School Plans] that the project is included in and/or a transportation problem/need that the project addresses.

List the applicable documents and pages:

SWT Long Range Plan - Suburb to Suburb Service Plan (P.55)

4.The project must exclude costs for studies, preliminary engineering, design, or construction engineering. Right-of-way costs are only eligible as part of bicycle/pedestrian projects, transit stations/stops, transit terminals, park-and-ride facilities, or pool-and-ride lots. Noise barriers, drainage projects, fences, landscaping, etc., are not eligible for funding as a standalone project, but can be included as part of the larger submitted project, which is otherwise eligible.

Check the box to indicate that the project meets this requirement. Yes

5.Applicants that are not cities or counties in the seven-county metro area with populations over 5,000 must contact the MnDOT Metro State Aid Office prior to submitting their application to determine if a public agency sponsor is required.

#### Check the box to indicate that the project meets this requirement. Yes

6.Applicants must not submit an application for the same project elements in more than one funding application category.

#### Check the box to indicate that the project meets this requirement. Yes

7. The requested funding amount must be more than or equal to the minimum award and less than or equal to the maximum award. The cost of preparing a project for funding authorization can be substantial. For that reason, minimum federal amounts apply. Other federal funds may be combined with the requested funds for projects exceeding the maximum award, but the source(s) must be identified in the application. Funding amounts by application category are listed below.

Transit Expansion: \$500,000 to \$7,000,000

Travel Demand Management (TDM): \$75,000 to \$300,000
Transit System Modernization: \$100,000 to \$7,000,000

Check the box to indicate that the project meets this requirement. Yes

8. The project must comply with the Americans with Disabilities Act.

Check the box to indicate that the project meets this requirement. Yes

9. The project must be accessible and open to the general public.

Check the box to indicate that the project meets this requirement. Yes

10.The owner/operator of the facility must operate and maintain the project for the useful life of the improvement.

#### Check the box to indicate that the project meets this requirement. Yes

11. The project must represent a permanent improvement with independent utility. The term independent utility means the project provides benefits described in the application by itself and does not depend on any construction elements of the project being funded from other sources outside the regional solicitation, excluding the required non-federal match. Projects that include traffic management or transit operating funds as part of a construction project are exempt from this policy.

#### Check the box to indicate that the project meets this requirement. Yes

12. The project must not be a temporary construction project. A temporary construction project is defined as work that must be replaced within five years and is ineligible for funding. The project must also not be staged construction where the project will be replaced as part of future stages. Staged construction is eligible for funding as long as future stages build on, rather than replace, previous work.

#### Check the box to indicate that the project meets this requirement. Yes

13. The project applicant must send written notification regarding the proposed project to all affected state and local units of government prior to submitting the application.

Check the box to indicate that the project meets this requirement. Yes

## **Requirements - Transit and TDM Projects**

#### For Transit Expansion Projects Only

1. The project must provide a new or expanded transit facility or service (includes peak, off-peak, express, limited stop service on an existing route, or dial-a-ride).

#### Check the box to indicate that the project meets this requirement. Yes

2. The applicant must have the capital and operating funds necessary to implement the entire project and commit to continuing the service or facility project beyond the initial three-year funding period for transit operating funds.

Check the box to indicate that the project meets this requirement. Yes

3. The project is not eligible for either capital or operating funds if the corresponding capital or operating costs have been funded in a previous solicitation. However, Transit Modernization projects are eligible to apply in multiple solicitations if new project elements are being added with each application.

Check the box to indicate that the project meets this requirement. Yes

#### Transit Expansion and Transit System Modernization projects only:

4. The applicant must affirm that they are able to implement a Federal Transit Administration (FTA) funded project in accordance with the grant application, Master Agreement, and all applicable laws and regulations, using sound management practices. Furthermore, the applicant must certify that they have the technical capacity to carry out the proposed project and manage FTA grants in accordance with the grant agreement, sub recipient grant agreement (if applicable), and with all applicable laws. The applicant must certify that they have adequate staffing levels, staff training and experience, documented procedures, ability to submit required reports correctly and on time, ability to maintain project equipment, and ability to comply with FTA and grantee requirements.

Check the box to indicate that the project meets this requirement. Yes

## Measure A: Project Location Relative to Jobs, Manufacturing, and Education

Existing Employment within 1/4 (bus stop) or 1/2 mile (transitway station) buffer

113449

Post-Secondary Enrollment within 1/4 (bus stop) or 1/2 mile (transitway station) buffer

0

Existing employment outside 1/4 or 1/2 mile buffer to be served by shuttle service (Letter of Commitment required)

Upload the "Letter of Commitment" on the 'Other Attachments' Form.

Existing Post-Secondary Enrollment outside 1/4 or 1/2 mile buffer to be served by shuttle service (Letter of Commitment required)

Upload the "Letter of Commitment" on the 'Other Attachments' Form.

Explanation of last-mile service, if necessary (Limit 1,400 characters; approximately 200 words):

SouthWest Transit operates SouthWest Prime, an on-demand system put in place to serve the last mile for customers. SW Prime is an on-demand, shared ride, curb to curb service that is available within the cities of Eden Prairie, Chanhassen, Chaska, and Carver, MN. Any customer that arrives within the SouthWest Transit Service area can book a ride through a customer service advocate, computer, or smart phone application and receive a fast and comfortable ride. Riders who transfer to or from a fixed route will receive the Prime ride at a discounted rate.

1468246061170\_population summary.pdf

**Upload Map** 

### Measure B: Transit Ridership

Select multiple routes

Existing transit routes directly connected to the project

4, 6, 490, 493, 535, 537, 538, 539, 540, 542, 578, 588, 589, 684, 687, 690, 691, 692, 694, 695, 697, 698, 699

Planned Transitways directly connect to the project (mode and alignment determined and identified in the 2040 TPP)

Southwest LRT (METRO Green Line Extension), American Boulevard Arterial BRT

**Upload Map** 

1468246792865\_Transit Connections.pdf

## Response

Met Council Staff Data Entry Only

Average number of weekday trips

0

### A Measure:

**Service Type** 

Urban and Suburban Local Routes

New Annual Ridership (Integer Only)

368800

Peer routes chosen:

Route 684 (SW): This route was chosen for the fact that geographically speaking, it is comparable to the proposed project in that the two routes both travel through the Golden Triangle. The two routes are also comparable in that the two both serve the Golden Triangle and proceed to travel in an express style to serve more populated areas.

Route 694 (SW): Route 694 was chosen for the fact that it also operates in Bloomington and travels along the 494 corridor. While it is much smaller route in terms of miles, the route does pull from a similar market that the proposed service plans to.

Route 542 (MT): This route was chosen because it is comparable to the proposed route in that it offers suburb to suburb commuter based service at a similar frequency. Route 542 operates in Bloomington, traveling along American blvd and has a termination that is also the Mall of America.

SouthWest Transit staff based ridership calculations off of annual 684 ridership numbers for the following reasons: out of the closest peer routes in the region the 684 is most comparable in length and frequency, the 684 also operates in both an express and local context, both travel through the Golden Triangle, and both the 684 and the proposed route serve similar markets. For the purpose of this application, three peer routes were chosen. However, it is the opinion of SWT staff that the proposed route does not really fit into the suburban and local route context. SWT views the proposed project as a suburb to suburb commuter based route. The proposed project does travel locally, however its destinations are not local and the primary purpose of the service is to facilitate

Assumptions Used (Limit 2,800 characters; approximately 400 words)

travel to and from employment centers.

Using the 684 annual ridership number as a base, SWT staff gathered regional forecast information found through the Metropolitan Council for the communities that would be served by the proposed route. Figures gathered are shown below:

#### **CITY**

Eden Praire: 2010-48775, 2020-57700, DIF-8925, %CHANGE-18.30%

Chanhassen: 2010-10905, 2020-15200, DIF-4295, %CHANGE-39.39%

Chaska: 2010-11123, 2020-13600, DIF-2477, %CHANGE-22.27%

Bloomington: 2010-24084, 2020-32100, DIF-8016,

%CHANGE-33.28%

Describe Methodology: How Park-and-Ride and Express Route Projections were calculated and which Urban and Suburban Local Route(s) were selected (Limit 2,800 characters; approximately 400 words)

> Since the proposed project's frequency is three and a half times that of the 684, the first calculation was multiplying annual 684 ridership by 3.5 which gives an annual ridership figure of 286,541.50. From there, 2020 employment numbers were summed and calculated to analyze the likely percentage that SWT could gather from this future employment base. Out of the 185,200 jobs that are projected for 2020, SWT believes that the proposed project will capture 22% of those potential riders which is 40,879. Assuming riders would ride to and from their employment, this number is doubled to account for morning and afternoon trips and becomes 81,758. This calculation is added to the sample ridership gained through the annual 684 numbers and are summed to create the New Annual Ridership.

### Measure A: Project Location and Impact to Disadvantaged Populations

#### **Select One:**

Projects service directly connects to Area of Concentrated Poverty with 50% or more of residents are people of color (ACP50)

Yes

Projects service directly connects to Area of Concentrated Poverty

Projects service directly connects to census tracts that are above the regional average for population in poverty or population of color

Yes

Project's service directly connects to a census tract that is below the regional average for population in poverty or populations of color or includes children, people with disabilities, or the elderly

SouthWest Transit wishes to further facilitate regional travel with the implementation of the proposed project. Ridership within the SWT service area will have expanded options for regional travel. The service will also expand on reverse-commute services. SWT anticipates a connection between incoming reverse commute riders at the Mall of America (via blue or red line service) and the employment centers of the Golden Triangle will facilitate economic growth for the region as well as provide reliable service for these riders.

Response (Limit 2,800 characters; approximately 400 words):

**Upload Map** 

1468247049930\_socio-economic.pdf

### **Measure B: Affordable Housing**

City/Township Number of Stops in City/Township

Eden Prairie 5.0

Bloomington 4.0

## Affordable Housing Scoring - To Be Completed By Metropolitan Council Staff

City/Township	Number of Stops in City/Township	Total Number of Stops	Score	Score	Stops/Total Number of Stops	Multiplied by Segment percent	,
		0		0	0	0	)

### Affordable Housing Scoring - To Be Completed By Metropolitan Council Staff

0

Total Number of Stops in City 9.0

Total Housing Score

## **Measure A: Daily Emissions Reduction**

New Daily Transit Riders
(Integer Only)
1450

Distance from Terminal to Terminal (Miles) 20.029

VMT Reduction 29042.05

CO Reduced 69410.4995

NOx Reduced 4646.728

CO2e Reduced 1.0646816E7

**PM2.5 Reduced** 145.2103

VOCs Reduced 871.2615

Total Emissions Reduced 1.072189E7

## Measure A: Roadway, Bicycle, and Pedestrian Improvements

SouthWest Transit has and continues to take action to further improve bike and pedestrian elements both within SWT facilities as well as in a SWT vehicle and after the rider exits a SWT vehicle. SouthWest offers a bike rental program in which applicants can rent a bike for a day or for the entire summer. By providing this program, SWT promotes and supports the choice of riders to use motor-less methods of transportation. By building walking paths around, to, and from park and ride facilities, SWT provides safe walkable options for those who choose; further promoting healthier methods of transportation.

These elements are centered around SWT's Park and Ride facilities. These elements are not included into the plan as the proposed project is specifically a fixed-route transit service.

Response (Limit 2,800 characters; approximately 400 words)

## **Transit Projects Not Requiring Construction**

If the applicant is completing a transit or TDM application that is operations only, check the box and do not complete the remainder of the form. These projects will receive full points for the Risk Assessment.

Park-and-Ride and other transit construction projects require completion of the Risk Assessment below.

Check Here if Your Transit Project Does Not Require Construction Yes

**Document not started** 

Measure A: Risk Assessment		
1)Project Scope (5 Percent of Points)		
Meetings or contacts with stakeholders have occurred		
100%		
Stakeholders have been identified		
40%		
Stakeholders have not been identified or contacted		
0%		
2)Layout or Preliminary Plan (5 Percent of Points)		
Layout or Preliminary Plan completed		
100%		
Layout or Preliminary Plan started		
50%		
Layout or Preliminary Plan has not been started		
2%		
Anticipated date or date of completion		
3)Environmental Documentation (5 Percent of Points)		
EIS		
EA		
PM		
Document Status:		
Document approved (include copy of signed cover sheet)	100%	
Document submitted to State Aid for review	75%	date submitted
Document in progress; environmental impacts identified; review request letters sent		
50%		

Anticipated date or date of completion/approval

#### 4) Review of Section 106 Historic Resources (10 Percent of Points)

No known historic properties eligible for or listed in the National Register of Historic Places are located in the project area, and project is not located on an identified historic bridge

100%

Historic/archeological review under way; determination of no historic properties affected or no adverse effect anticipated

80%

Historic/archaeological review under way; determination of adverse effect anticipated

40%

Unsure if there are any historic/archaeological resources in the project area

0%

Anticipated date or date of completion of historic/archeological review:

Project is located on an identified historic bridge

#### 5) Review of Section 4f/6f Resources (10 Percent of Points)

4(f) Does the project impacts any public parks, public wildlife refuges, public golf courses, wild & scenic rivers or public private historic properties?6(f) Does the project impact any public parks, public wildlife refuges, public golf courses, wild & scenic rivers or historic property that was purchased or improved with federal funds?

No Section 4f/6f resources located in the project area

100%

No impact to 4f property. The project is an independent bikeway/walkway project covered by the bikeway/walkway Negative Declaration statement; letter of support received

100%

Section 4f resources present within the project area, but no known adverse effects

80%

Project impacts to Section 4f/6f resources likely coordination/documentation has begun

50%

Project impacts to Section 4f/6f resources likely coordination/documentation has not begun

30%

Unsure if there are any impacts to Section 4f/6f resources in the project area

0%

6) Right-of-Way (15 Percent of Points)

100% Right-of-way, permanent or temporary easements has/have been acquired 100% Right-of-way, permanent or temporary easements required, offers made 75% Right-of-way, permanent or temporary easements required, appraisals made 50% Right-of-way, permanent or temporary easements required, parcels identified 25% Right-of-way, permanent or temporary easements required, parcels not identified 0% Right-of-way, permanent or temporary easements identification has not been completed Anticipated date or date of acquisition 7)Railroad Involvement (25 Percent of Points) No railroad involvement on project 100% Railroad Right-of-Way Agreement is executed (include signature page) 100% Railroad Right-of-Way Agreement required; Agreement has been initiated 60% Railroad Right-of-Way Agreement required; negotiations have begun 40% Railroad Right-of-Way Agreement required; negotiations not begun 0% Anticipated date or date of executed Agreement 8)Interchange Approval (15 Percent of Points)\*

Right-of-way, permanent or temporary easements not required

\*Please contact Karen Scheffing at MnDOT (Karen.Scheffing @state.mn.us or 651-234-7784) to determine if your project needs to go through the Metropolitan Council/MnDOT Highway Interchange Request Committee.

Project does not involve construction of a new/expanded interchange or new interchange ramps

100%

Interchange project has been approved by the Metropolitan Council/MnDOT Highway Interchange Request Committee

100%

Interchange project has not been approved by the Metropolitan Council/MnDOT Highway Interchange Request Committee

0%

9)Construction Documents/Plan (10 Percent of Points)

Construction plans completed/approved (include signed title sheet)

100%

Construction plans submitted to State Aid for review

Construction plans in progress; at least 30% completion

50%

Construction plans have not been started

0%

Anticipated date or date of completion

10)Letting

**Anticipated Letting Date** 

#### Measure: Cost Effectiveness of Emissions Reduction

**Total Annual Operating Cost:** \$1,801,460.20

**Total Annual Capital Cost of Project** \$320,000.00

**Total Annual Project Cost** \$2,121,460.20

> The proposed project is exclusively operations based in funding. Therefore, 3 years of useful life was used in calculating Total Annual Operating

Cost.

Assumption Used (Limit 1400 Characters; approximately 200

words):

Capital Funds for eight 35'-40' cutaway vehciles (\$1.6M)/5 years of useful life (Medium Duty Transit

Buses) = \$320,000.

(Limit 1400 Characters; approximately 200 words)

**Points Awarded in Previous Criteria** 

**Cost Effectiveness** \$0.00

## **Other Attachments**

File Name	Description	File Size
memo.pdf	memo	169 KB
MOA Connector Schedule.pdf	Schedule for MOA Service	182 KB
MOA Resolution.pdf	MOA Resolution	57 KB
population summary.pdf	Population Summary	219 KB
Regional Economy.pdf	Regional Economy Map	394 KB
socio-economic.pdf	socio-economic map	382 KB
Transit Connections.pdf	Transit Connections Map	396 KB

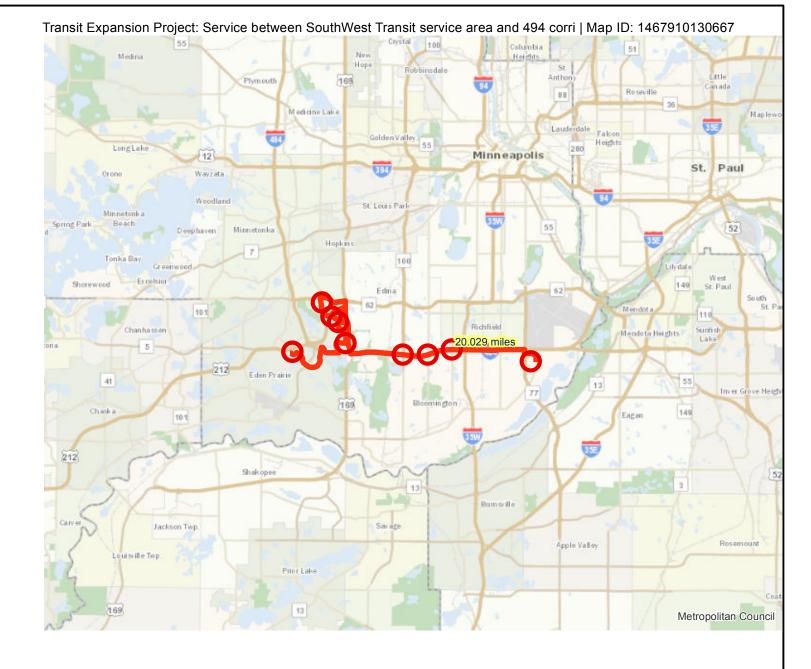
# **Population Summary**

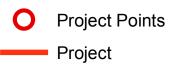
## Results

Within QTR Mile of project: Total Population: 18796 Total Employment: 82286

Within HALF Mile of project: Total Population: 41982 Total Employment: 113449

Within ONE Mile of project: Total Population: 87745 Total Employment: 160933



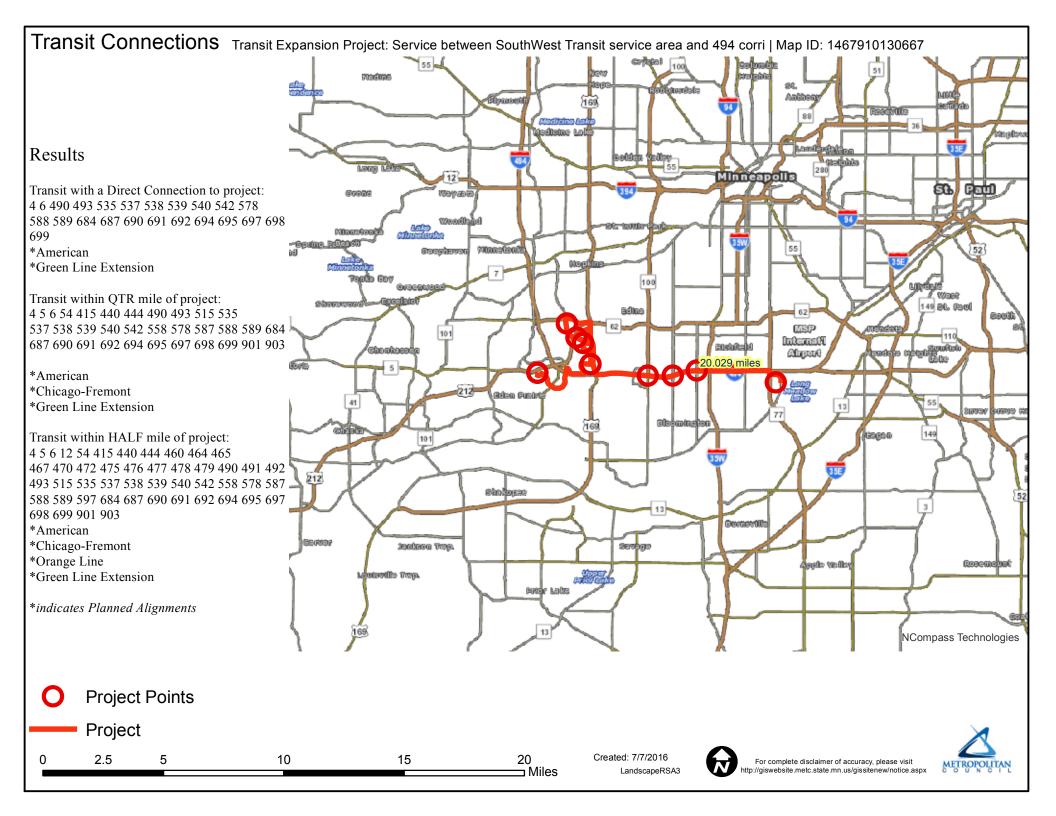


0 2.5 5 10 15 20 Miles

Created: 7/7/2016 LandscapeRSA4







Socio-Economic Conditions Transit Expansion Project: Service between SouthWest Transit service area and 494 corri | Map ID: 1467910130667 ക്ഷിക Tymeutt Results altetne tati Solden Valley. Project census tracts are above the regional average for SGP CENT Walles Manual population in poverty or population of color: (0 to 18 Points) @usenmond-149 86. (200) 62 101 Remedal existence of Aliment 20.029 miles andra pere SCHOOL BEING Jackson Tap. gete valle Constitution (Constitution) Ortor Labo NCompass Technologies **Project Points** Area of Concentrated Poverty Above reg'l avg conc of race/poverty Project Area of Concentrated Povertry > 50% residents of color 2.5 10 15 20 Created: 7/7/2016 For complete disclaimer of accuracy, please visit http://giswebsite.metc.state.mn.us/gissitenew/notice.aspx



## **SOUTHWEST TRANSIT**

## **MEMORANDUM**

TO:

**SouthWest Transit Commission** 

FROM:

Dave Jacobson, COO

Matt Fyten, Manager of Planning and Customer Experience

DATE:

June 13, 2016

SUBJECT:

**Grant Applications** 

### REOUSTED ACTION:

That the SouthWest Transit (SWT) Commission adopt Resolutions 16-09, 16-10, 16-11 and 16-12 to submit three separate Congestion Mitigation Air Quality (CMAQ) grants to the Metropolitan Council and one Mobility on Demand (MOD) grant to the Federal Transit Administration (FTA) authorizing its Chief Executive Officer to submit the following grant applications:

- 1. CMAQ/Met Council for **expansion** of the fleet by 10 coaches for a total request of \$6.5 million.
- 2. CMAQ/Met Council for **expansion** of the fleet with four electric buses with charging equipment, supplies and ancillary equipment for a total request of \$5.5 million.
- 3. CMAQ/Met Council for **expansion** by adding a Park and Ride facility in the area of Highway 169 and Pioneer Trail, for acquisition of land and construction of a park and ride facility for a total request of \$7,000,000.
- 4. Mobility on Demand (MOD)/Federal Transit Administration (FTA) application for research on new technology options for our On Demand SW Prime system for a total request of \$100,000.

#### **BUDGET IMPACT:**

In a successful award of a CMAQ grant and/or a MOD grant, requests require a 20 percent match to the 80 percent federal contribution. Below are the estimated costs of each project as well as the estimated 20 percent local match.

- 1. Bus Expansion: 20 percent of \$6,500,000 is \$1,300,000 for local match;
- 2. Bus Modernization: 20 percent of \$5,500,000 is \$1,100,000 for local match;
- 3. Park and Ride facility in the area of 169 and Pioneer Trail: 20 percent of \$7,000,000 is \$1,400,000 for local match; and
- 4. MOD for creative software options, 20 percent of \$100,000 is \$20,000 for local match.

If the SWT CMAQ and/or the MOD grants are successful and the Metropolitan Council is either unable or unwilling to provide the 20 percent local match, the responsibility for the local match then falls to the SWT Commission. At that point, staff would come back to the Commission requesting local support of the Commission. It will be at that point where the Commission will decide whether or not to move forward with the project and how the local match would be achieved.

#### **BACKGROUND:**

- 1. Bus Expansion of Ten Coaches
  - In anticipation of future growth due to population growth increasing the need for additional service these 10 buses would be placed into service serving all routes from the SWT communities to downtown, the U of M and other potential routes. Additionally, the buses would be also used for reverse commute, special events and other customer needs.
- 2. Bus Expansion of Four Electric Buses
  - Electric buses with low or no emissions is obviously environmental friendly and a direction that the Commission has voiced for the future. The current plan for these buses is to provide a "spine" of service between our different park and ride facilities on Highway 212 with at least one high speed charging station located at one end of the spine route. Potentially a second high speed charger could be located on the other end of the route too. Along with the buses and charging stations there will need to be some support equipment.
- 3. <u>169 Park and Ride, Expansion of Park and Rides</u>
  Looking to the future of service delivery the Highway 169 corridor is the next logical collection area for ridership. Currently SWT has a small park and ride off of Anderson Lakes Parkway and Hennepin Town Road known as the Preserve (in Jerry's parking lot). Unfortunately access to the existing park and ride lot is very cumbersome. By pursuing an up to 500 space facility with easier access in the 169 corridor customers and buses will open
  - another market that at this time is underserved.
- 4. MOD Project
  - The SW Prime software, with added software engineering, has the potential to provide us with real time data and predictive analysis to provide our passengers with transportation choices that best serve their needs and circumstances. Added modules will allow us fixed route integration with our current express routes and real-time analytics to help us better determine rider demand vs vehicles available with the goal of operating more efficiently and effectively.

#### RECOMMENDATION:

That the SouthWest Transit (SWT) Commission adopt Resolutions 16-09, 16-10, 16-11 and 16-12 to submit three separate Congestion Mitigation Air Quality (CMAQ) grants to the Metropolitan Council and one Mobility on Demand (MOD) grant to the Federal Transit Administration (FTA) authorizing its Chief Executive Officer to submit the following grant applications:

- 1. CMAQ/Met Council for **expansion** of the fleet by 10 coaches for a total request of \$6.5 million.
- 2. CMAQ/Met Council for **expansion** of the fleet with four electric buses with charging equipment, supplies and ancillary equipment for a total request of \$5.5 million.
- 3. CMAQ/Met Council for **expansion** by adding a Park and Ride facility in the area of Highway 169 and Pioneer Trail, for acquisition of land and construction of a park and ride facility for a total request of \$7,000,000.

4. Mobility on Demand (MOD)/Federal Transit Administration (FTA) application for research on new technology options for our On Demand SW Prime system for a total request of \$100,000.

EASTBOUND		WESTBOUND			
SOUTHWEST STATION	GOLDEN TRIANGLE	MALL OF AMERICA	MALL OF AMERICA	GOLDEN TRIANGLE	SOUTHWEST STATION
AM	AM	AM	AM	AM	AM
5:00	5:20	5:50	5:00	5:30	5:50
5:30	5:50	6:20	5:30	6:00	6:20
6:00	6:20	6:50	6:00	6:30	6:50
6:30	6:50	7:20	6:30	7:00	7:20
7:00	7:20	7:50	7:00	7:30	7:50
7:30	7:50	8:20	7:30	8:00	8:20
8:00	8:20	8:50	8:00	8:30	8:50
8:30	8:50	9:20	8:30	9:00	9:20
9:00	9:20	9:50	9:00	9:30	9:50
9:30	9:50	10:20	9:30	10:00	10:20
10:00	10:20	10:50	10:00	10:30	10:50
10:30	10:50	11:20	10:30	11:00	11:20
11:00	11:20	11:50	11:00	11:30	11:50
11:30	11:50	12:20	11:30	12:00	12:20
12:00	12:20	12:50	12:00	12:30	12:50
PM	PM	PM	PM	PM	PM
12:30	12:50	1:20	12:30	1:00	1:20
1:00	1:20	1:50	1:00	1:30	1:50
1:30	1:50	2:20	1:30	2:00	2:20
2:00	2:20	2:50	2:00	2:30	2:50
2:30	2:50	3:20	2:30	3:00	3:20
3:00	3:20	3:50	3:00	3:30	3:50
3:30	3:50	4:20	3:30	4:00	4:20
4:00	4:20	4:50	4:00	4:30	4:50
4:30	4:50	5:20	4:30	5:00	5:20
5:00	5:20	5:50	5:00	5:30	5:50
5:30	5:50	6:20	5:30	6:00	6:20
6:00	6:20	6:50	6:00	6:30	6:50
6:30	6:50	7:20	6:30	7:00	7:20
7:00	7:20	7:50	7:00	7:30	7:50



# SOUTHWEST TRANSIT COMMISSION RESOLUTION #16-16

Congestion Mitigation Air Quality (CMAQ) grant application for Connector Service between Eden Prairie and the Mall of America (MOA)/Airport

WHEREAS, SouthWest Transit (SWT) operates as a Joint Powers entity established by the Cities of Eden Prairie, Chaska and Chanhassen to provide transit services under the laws of the State of Minnesota including Minnesota Statute Sections 473.384, 473.388 and Statute 471.59; and

WHEREAS, the SouthWest Transit Commission considers it in the best interest of the agency to apply for a Congestion Mitigation Air Quality (CMAQ) grant to increase service and people movement between communities;

WHEREAS, this service will connect the SWT service area with the numerous ridership attractors that exist along the 494 corridor including the Mall of America, Airport, Southtown Mall, Normandale Office Park, Normandale Community College, and a significant amount of jobs along the corridor.

WHEREAS, the proposed service will allow for greater to the jobs located within the SWT service area.

**NOW THEREFORE, BE IT RESOLVED** that the SWT Commission authorizes its Chief Executive Officer to submit a Congestion Mitigation Air Quality (CMAQ) grant application to the Metropolitan Council for the acquisition of four electric-powered expansion vehicles and ancillary infrastructure to operate planned connector service in the SWT service area.

ADOPTED by the Commission of SouthWest Transit on June 23, 2016.

Jay Rohe, Chairperson

....

Len Simich, Chief Executive Officer


# **Population Summary**


## Results

Within QTR Mile of project: Total Population: 18796 Total Employment: 82286

Within HALF Mile of project: Total Population: 41982 Total Employment: 113449

Within ONE Mile of project: Total Population: 87745 Total Employment: 160933



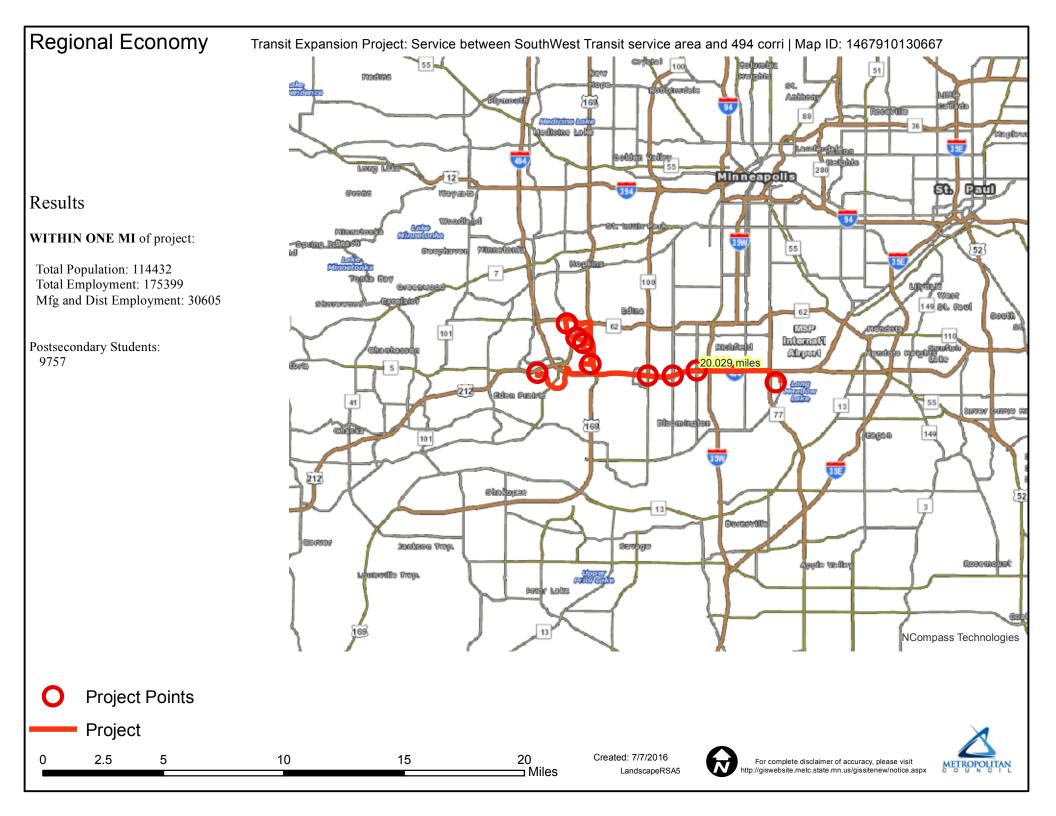


0 2.5 5 10 15 20 Miles

Created: 7/7/2016 LandscapeRSA4







Socio-Economic Conditions Transit Expansion Project: Service between SouthWest Transit service area and 494 corri | Map ID: 1467910130667 ക്ഷിക Tymeutt Results altetne tati Solden Valley. Project census tracts are above the regional average for SGP CENT Walles Manual population in poverty or population of color: (0 to 18 Points) @usenmond-149 86. (200) 62 101 Remedal existence of Aliment 20.029 miles andra peren SCHOOL BEING Jackson Tap. gete valle Constitution (Constitution) Ortor Labo NCompass Technologies **Project Points** Area of Concentrated Poverty Above reg'l avg conc of race/poverty Project Area of Concentrated Povertry > 50% residents of color 2.5 10 15 20 Created: 7/7/2016 For complete disclaimer of accuracy, please visit http://giswebsite.metc.state.mn.us/gissitenew/notice.aspx

