

#### 12/08/2014 Joint Meeting Community Development & Transportation Committees

Lucy Ferguson Galbraith Director, TOD





## **Transit Oriented Development**

- TOD = Walkable places served by transit where people can live, work, shop, play, etc.
- People want TOD!

In 2013, more than half of Minnesotans said they wanted to live in walkable, mixed- use neighborhoods, according to a survey by the National Association of Realtors.



Green Line TOD @ Raymond Station Served by Bus Routes 16, 30, 63, 67, 87



## **TOD Why & Where**

 Transit creates value. TOD belongs around all kinds of transit- LRT, Commuter Rail, BRT, & Fixed Route Bus

#### NorthStar TOD @ Ramsey Station







3

## **TOD Policy Goals**

- 1. Maximize the development impact of transit investments *Community building*
- 2. Support regional economic competitiveness

Businesses connected to more customers & employees

• 3. Advance equity

Affordable housing & good jobs in TODs

• 4. Support a 21st century transportation system Increase ridership & revenues



Blue Line TOD @ 46<sup>th</sup> Street Served by Bus Routes 7, 9, 46, 74, 84, 436, 446





## Outline

- Internal Coordination
- External Coordination
- Joint Development
- TOD Fund
- 2015 Work Plan

## **Internal Coordination**

Metropolitan Council TOD Internal Working Group

Coordinated by the TOD Office

Communications **Engineering and Facilities Environmental Services** Finance **General Counsel** Livable Communities Local Planning Assistance Marketing Metropolitan Transportation Services **Real Estate Regional Policy and Research** Service Development **Street Operations** Transitway Project Offices

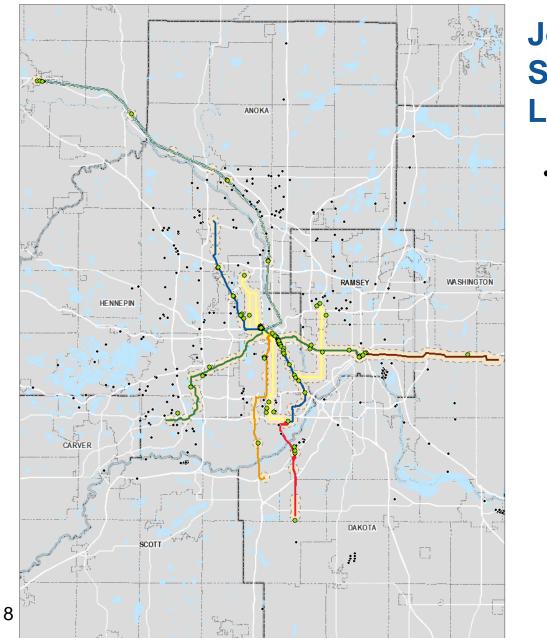


### **External Coordination: PRO TOD Working Group**

- 2014 work plan completed
- 2015 TOD Office will arrange 4 TOD forums
- TOD tour(s)
- TOD across the region
- Equitable TOD
- Employment TOD
- TOD best practices






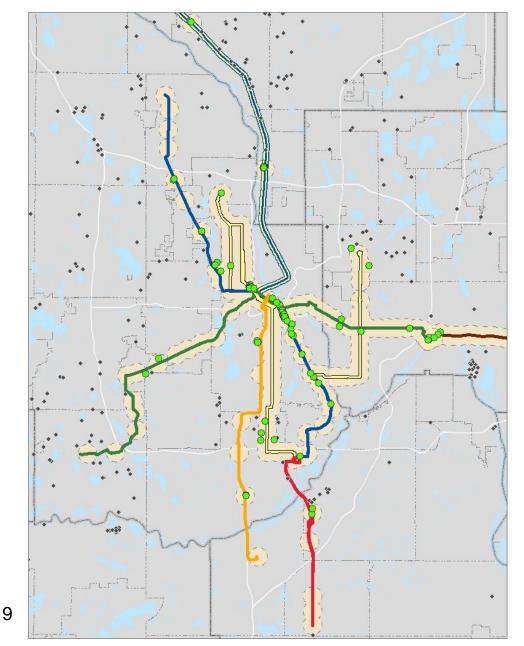


Joint Development: Site selection process Land Inventory

• 411 total parcels




a service of the Metropolitan Council

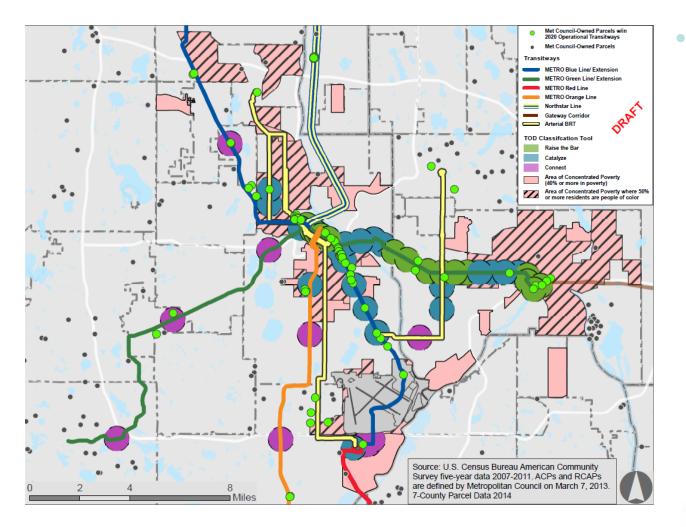


### Joint Development: Site selection process

110 within identified transitways62 parcels identified for further analysis



O

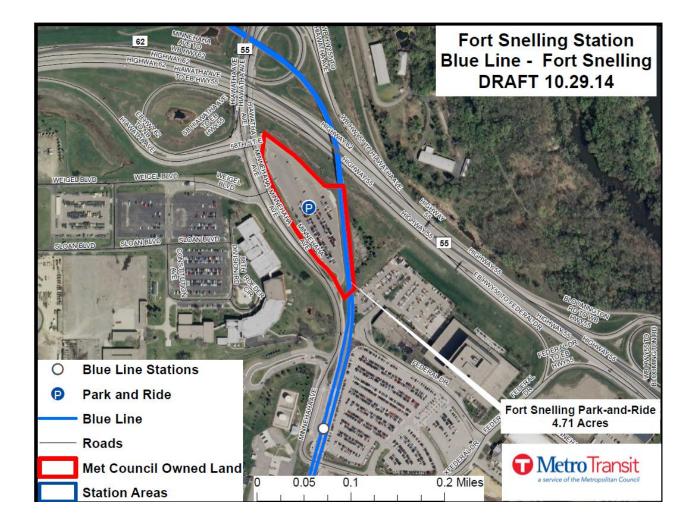


TOD Classification Tool & Areas of Concentrated Poverty (ACP)



O

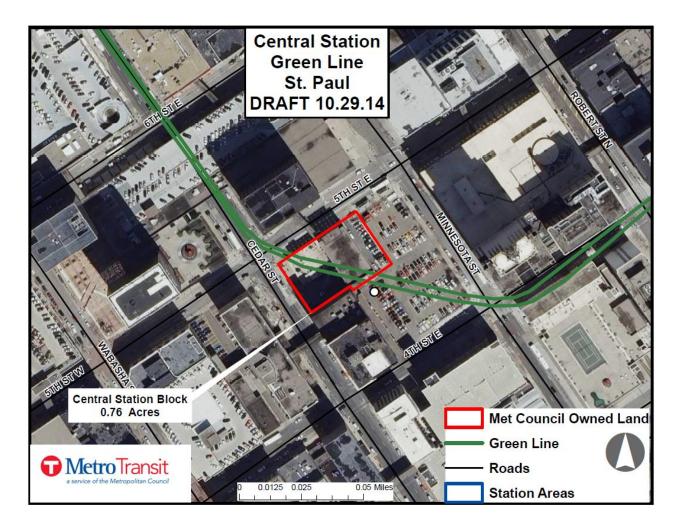
Possible TOD: Redevelop some or all of Fort Snelling Park & Ride on the Blue Line





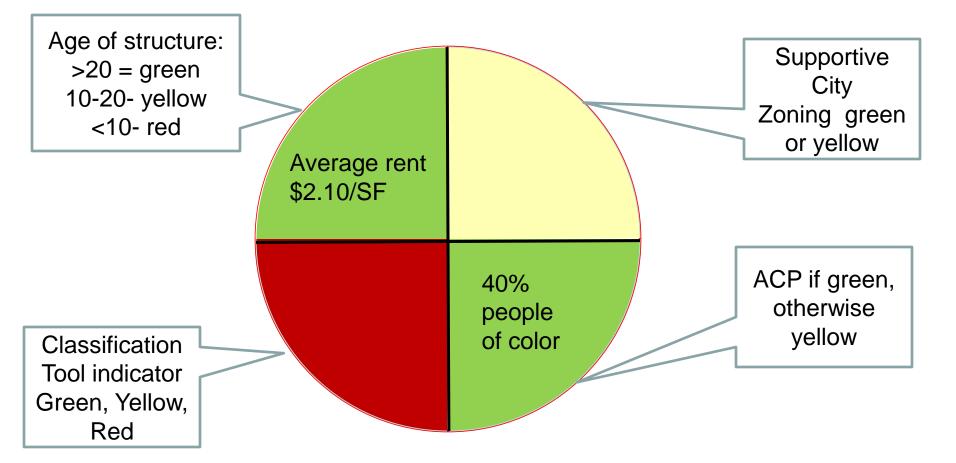
Ð

Possible TOD: Develop Central Station Block in Downtown St. Paul





## **Possible Indicators- Example graphic**





### **TOD Fund- Allocation by Goal**

# Maximize the development impact of transit investments by integrating transportation, jobs, and housing

Pre-development due diligence, solicitation process, deal negotiation and finalization.

# Support Regional Economic Competitiveness by leveraging private investment

Opportunities to support pilot projects, innovative placemaking, and share lessons learned.

#### Advance Equity by improving multimodal access opportunity for all

Identify opportunities to advance equitable development throughout the region

# Support 21<sup>st</sup> century transportation system through increase ridership & revenues

Building the portfolio of future capital projects.



### 2015 Work Plan

Strategy 1: Prioritize Resources

Strategy 2: Focus on Implementation

**Strategy 3: Effective Communication** 

Strategy 4: Collaborate with Partners

Strategy 5: Coordinate Internally



## Ð

### **Possible policy items for consideration in 2015:**

- Review existing TOD & Real Estate policies for consistency on
  - Standard disposition policy for properties no longer needed for the

original purpose

- Unsolicited development proposals
- Preference for ground lease v. sale
- Review existing policies in light of new FTA guidance for Joint

Development of properties that have a federal interest



## **TOD resources**

### • Land

Develop TOD projects on Metropolitan Council-owned property

### Funding

Multiple Metropolitan Council grants for TOD planning & implementation


• Time & expertise

Technical assistance to communities on TOD planning, design, & implementation

### Partnerships

Work with partners on TOD opportunities & challenges in the region

Be the Region's One-Stop TOD Shop



Green Line TOD @ Dale St. Served by Bus Routes 16, 65





### tod@metrotransit.org

