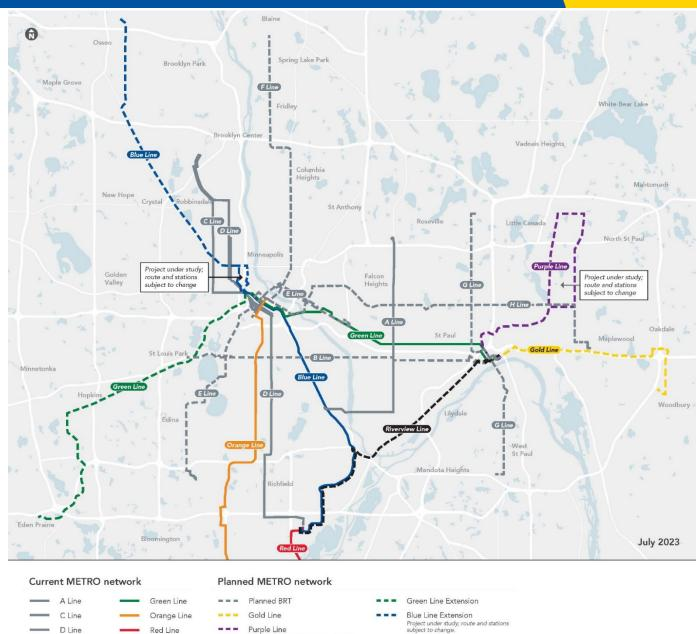


METRO Transitways Construction Update Green Line Extension and Gold Line Transportation Advisory Board October 18, 2023

METRO line	Opened/Opening
Blue Line	2004
Red Line	2013
Green Line	2014
A Line	2016
C Line	2019
Orange	2021
D Line	2022
B Line	2025
E Line	2025
Gold Line	2025
F Line	2026
G Line	2027
H Line	2028
Green Line Extension	2027
Blue Line Extension	2030



--- Purple Line

subject to change.

Project under study; route and stations

--- Riverview Line

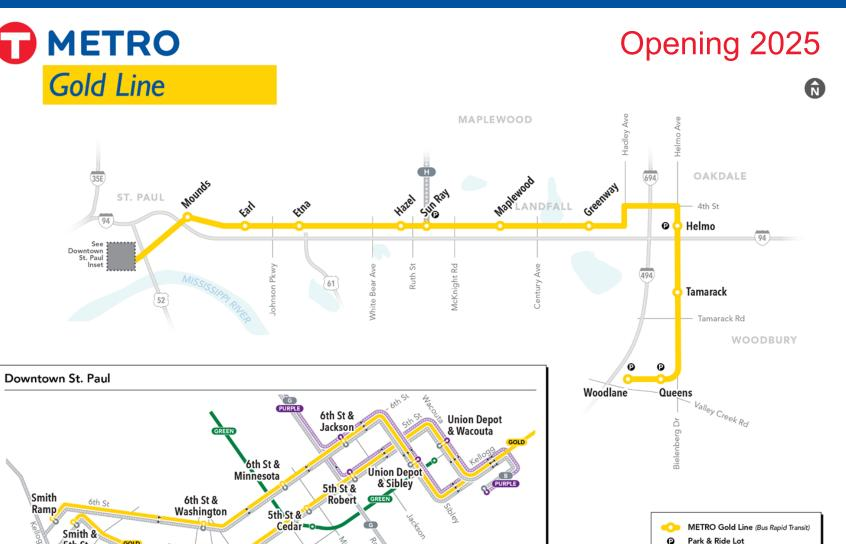
D Line

Blue Line

Red Line



Gold Line BRT



Current METRO lines

Planned METRO lines

Green Line (Light Rail)

Purple Line (Bus Rapid Transit)
B, G & H lines (Bus Rapid Transit)

5th St

5th St

Rice

Park


Gold Line Overview:

- Frequent, all-day service operating primarily in busonly lanes
- Budget: \$505.3 million
- 10-miles & 16 new stations
- 17 BRT-branded 60' buses (12 diesel, 5 electric)
- BRT upgrades to existing East Metro Garage in St. Paul
- 3 surface park-and-rides and 1 parking structure
- 8 grade-separated BRT crossings
- Metropolitan Council Districts 11, 12, and 13

4

Gold Line BRT Construction – Bielenberg Bridge

Includes Regional Solicitation Funding





Bielenberg Bridge

Opens in late 2023!



Gold Line BRT Construction – Woodbury/Oakdale




<image>

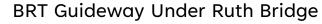
Helmo Avenue near 4th Street



Bielenberg Drive

Gold Line BRT Construction – East St. Paul







Hazel Station and Guideway grading



T

Gold Line BRT Construction – East St. Paul



Etna Bridge






Hudson Road grading and Noise Walls



Gold Line BRT Construction – East St. Paul



Maple Street Pedestrian Bridge Includes Regional Solicitation Funding

Mounds Station



Gold Line BRT Construction – Downtown St. Paul

Includes Regional Solicitation Funding



Gold Line BRT Construction – Woodlane Park and Ride

Includes Regional Solicitation Funding



Site grading

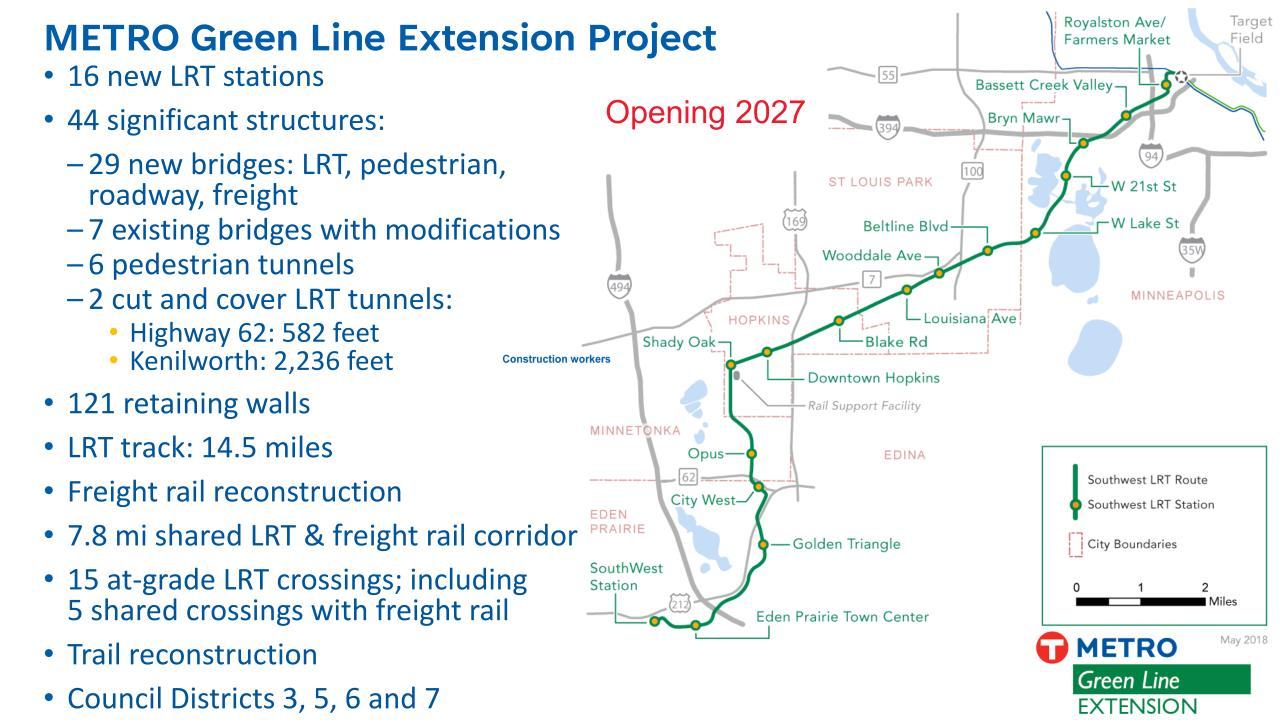


APR APR Tamarack Tamarack Rd WOODBURY Woodlane Valley Creek Rd Three-level structured park and ride, bus operator facility and station in Woodbury



Green Line Extension





Construction workers

• Putting people to work:

- 4,243 individuals working on the project through June 2023
- 3,444 reside in Minnesota
- Employing folks from 80% of counties statewide
- \$237.5 million billed by Disadvantage Business Enterprise companies (22%) for construction activities through July 2023, exceeding the overall goal of 15%
- Project reinvesting in communities throughout the Twin Cities and State

70 of 87 **Minnesota counties have** someone bringing home a Green Line Extension paycheck



Construction Update

- Civil Construction: ~75% complete
- Systems Construction:
 - ~15% complete on field work
 - ~60% complete overall
- \$2+ Billion in permitted & planned community development along the corridor
- System testing begins in 2026, opening expected in 2027



Eden Prairie







SouthWest Station Ribbon Cutting





City West Station

Minnetonka



Opus Station





Special Trackwork at Minnetonka-Hopkins LRT Bridge



Hopkins



Excelsior Boulevard LRT Bridge







Blake Road Station

St. Louis Park



Louisiana Avenue Station







Beltline Boulevard Station

Kenilworth LRT Tunnel, Minneapolis











Cedar Lake Channel Bridges/WPA Retaining Walls, Minneapolis







Trails in St. Louis Park



Belt Line Trail Bridge Includes Regional Solicitation Funding



Wooddale Underpass Includes Regional Solicitation Funding



Pedestrian and Trail Bridge Construction, Minneapolis



Bryn Mawr Station Pedestrian Bridge







Luce Line Trail Bridge at Bassett Creek Valley Station

Vertical Circulation Structures, Minneapolis



West Lake Street Station Connection to B Line







Bassett Creek Valley Station

North Loop Bridges, Minneapolis





Glenwood Avenue Bridges





LRT Bridge over 5th Avenue/7th Street

Systems Work – OCS Pole Installation



SouthWest Station



East of Downtown Hopkins Station





Thank you