
2030 TRANSPORTATION Policy Plan

Summary Presentation 2010 Update



What is the Transportation Policy Plan? (TPP)

The region's long-range transportation plan

- Includes all modes of transportation: highway, transit, airports, freight, biking, pedestrians
- Meets the federal requirements for a long-range transportation plan



What is the Transportation Policy Plan? (TPP)

The region's long-range transportation plan

- As the region's Metropolitan Planning Organization (MPO) the Council is required to produce this plan
- Prepared in coordination with Mn/DOT, MAC, Transportation Advisory Board (TAB) and its Technical Advisory Committee (TAC) and task forces focused on the bicycle, pedestrian, and aviation plans.

2030

TRANSPORTATION

Policy Plan

Why update the TPP now?

- Federal requirement to update every 4 years
- Prior highway plan needed to be updated to meet federal requirement for fiscally constrained plan
- Prior plan did not include major expansion projects – just TIP and bridge improvements

2030

TRANSPORTATION

Policy Plan

Why update the TPP now?

- Jan. 2009 TPP committed to develop a new highway investment policy direction by 2010
- Major studies completed since January 2009
 - Metropolitan Highway System Investment Study (MHSIS)
 - MnPASS II Analysis
 - Congestion Mitigation Safety Plan (CMSP)
 - Major Projects Reassessments
- Aviation plan updated with new forecasts

How is the plan prepared?

- Prepared in partnership with Minnesota Department of Transportation (Mn/DOT), Metropolitan Airports Commission (MAC)
- Input from Transportation Advisory Board (TAB), its technical and policy committees
- TAB recommended draft plan (July)
- Public input (August October)
- Council adoption (November)

Stakeholder, public input

- Highway study outreach January through May
- TAB technical and policy committees June, July

2030

TRANSPORTATION

Policy Plan

- Transportation Committee July 26
- Public Hearings August, September

Public comment period

- Aug. 23 through Oct. 7
- Comments from more than 220 individuals and organizations

 7 counties, 24 cities, 23 organizations, 9 legislators, 153 metro-area residents

- Cited more than 300 specific issues
- <u>Public Comment Report</u> available at metrocouncil.org (or click link)

Primary plan changes

- Regional Mobility
 - Congestion Management Plan
 - Performance Measurement
- Highways
 - Updated investment strategy
 - Includes updates from recent studies
- Aviation first major update since 1996



Plan Highlights by Chapter

Transportation Finance

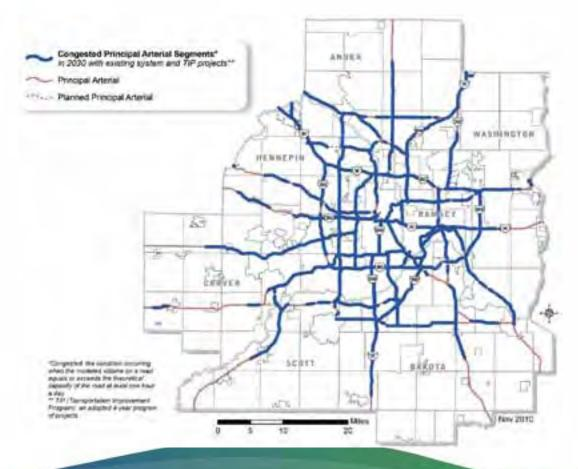
- Federal law requires plan to be based only on revenues that are expected
- Cannot project beyond expected revenue streams
- Mn/DOT prepares highway estimates
- Metropolitan Council prepares transit estimates



Transportation Finance

Issues Identified

- Lack of funding for highway expansion
- Volatility and decrease of Motor Vehicle Sales Tax (MVST) revenues
- Revenue source lacking to grow bus operations
- Increasing gas prices/flat gas tax revenues
- Costs rising faster than inflation
- Uncertain future of federal revenues



Issues

- 3.6 million metro residents in 2030
- In 2030, most highways will experience congestion
- More than 6 times the available resources is necessary to "solve" congestion

Managing Congestion

- Optimize highway investments to move more people (not just vehicles)
- Invest in strategic highway and transit expansion
- Promote transportation-efficient land use
- Promote alternatives to driving alone (walking, biking, carpooling, telecommuting, etc.)
- Provide travel choices between driving alone in an automobile

- Defines Congestion Management Process (CMP) as required by federal law.
- Emphasizes multi-modal approach to addressing congestion
 - Highway Transportation System Management (TSM)
 - Transportation Demand Management (TDM)
 - Transit Opportunities
 - Land Use Policy

2010 TDM Study recommendations include:

- Focus local and regional TDM efforts on
 - employment centers
 - corridors with significant investments in multimodal options
- Develop consistent regional performance measures for program evaluation
- Allocate future funding based on monitored performance

Region has a strong foundation for implementing management solutions:

- Mn/DOT is a national leader in management infrastructure investments
- 300 miles of bus-only shoulders
- Successful experiences with lower-cost/ high-benefit projects
- Existing use of pricing

Building a flexible highway strategy:

- Manage rather than eliminate congestion
- Lower-cost projects
- Fully utilize right-of-way, pavement, capacity
- Multi-modal system investments
- Reservoir of future policy-consistent projects
- Guidelines for locally initiated highway projects

Regional Highway Investment 2011-2030 TIP 2011-2014 Local and Mn/DOT Highway \$1.3 B

Chapter 152 Bridge \$1.1 B

2015-2030 Funds (est.) \$3.6 - \$4.2 B State Road Construction Ch. 152 Bridge (2015-2018) \$.3B **Regional Solicitation** <u>\$1.7 - \$1.8 B</u> \$8.0 - \$8.7 B

Total Investment

State Road Construction Funds, Metro District (in millions)				
	Federal *	State	Total	
2015 - 2020	\$ 430	\$ 900	\$ 1,330	
2021 - 2030	\$ 950	\$ 1,550	\$ 2,500	
TOTAL	\$ 1,380	\$ 2,450	\$ 3,830	

*Mn/DOT Metro receives an average 45% of the federal funds that come to the region.

2015-2030 Congestion Mitigation Funding				
(in millions)				
	2015-20	2021-30	2015-30	
Active Traffic Management	\$ 30	\$ 50	\$ 80	
Lower-Cost / High-Benefit (CMSP Projects)	\$ 120	\$ 200	\$ 320	
Managed Lane / Strategic Capacity Enhancements	\$ 170	\$ 330	\$ 500	
TOTALS	\$ 320	\$ 580	\$ 900	

Proposed Active Traffic Management (ATM)

raffic	Mn/DOT Active Traffic Management System (all bunk highways shown)
ement	Coordinated, ATMS implace or funded by 2011 Coordinated, And Planted sof funded, nor programmed Prevery Management System Fiseway Management System Revery Management System Revery Management System Revery Management System Revery Management System
	THE HHEPIN RAMSER WASHINGTON
	SCORT SCORT B S 10 20 Aune 2010

Lower Cost, High Benefit Projects



MnPASS Managed Lane Vision

Existing Managed Lane Future Managed Lane Expansion			5	
A Direct Connection Through Movement Only	-4	No-		
	- 2 '	E P	(-)	
	h	The last		1
	THE .	JIT		
	- ~		II	1
	-	HI	SEN	
	~		AN	
	G	- int	17	
		- EK	1	26
	-2	1	1	/
	1	1	Ĵ	3
11			(N I
Clinet,		Miles		June 2010

"Reservoir" of Projects

- Metropolitan Highway System Investment Study (MHSIS) policy direction
- Approximately \$1 billion to \$1.5 billion in projects
- Final recommendations being developed
 - How to grow MnPASS system
 - Integrate with MnPASS II analysis

Non-Freeway Trunk Highway Investments: Policy Direction

- Preservation, safety and management investments
- Lower-Cost/High-Benefit Projects
- Intersection conversion/mobility projects based on Mn/DOT reassessment

Non-Freeway Trunk Highway Investments: Funding Sources

- Preservation Set Asides
- Transportation System Management (CMAQ)
- Highway Safety Improvement Project (HSIP)
- Cooperative Agreements
- STP

Project Funding Priorities 2015 - 2020

Category	Projected Budget
Active Traffic Management (ATM) Add and Enhance Electronic Infrastructure of Trunk Highways ATM required for I-494 Managed Lane, Westbound from I-35W to TH 100	\$30 million \$23 million \$7 million
 Lower-cost/High-benefit Set aside to be programmed through CMSP process under development Available for lower cost/high benefit projects in Table 6-ABC and others Highway 252, add general purpose lane north and south of 81st Ave. intersection to complete 3 general purpose lanes northbound 	\$60 million \$60 million \$57 million \$3 million
Capacity Enhancements Extend Highway 610 to I-94 with lower-cost investment 35E/Cayuga managed lane, direct connection to CBD and/or extension MnPASS II set aside; This would be reduced if Highway 610 or I-35E costs increase	\$170 million \$85 million \$15-50 million \$35-70 million

Transit

What's New

- Project status/maps updated
- Midtown, intercity rail, multi-modal hubs added to transitway map
- Language revised on commuter rail feasibility
- Acknowledges work on transitway guidelines

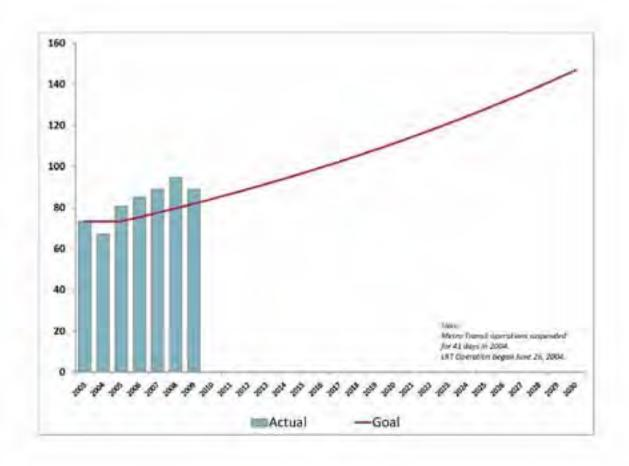
Transit

Continue progress toward goal of doubling regional ridership by 2030

- Strengthening the region's bus system
- Building a network of transitways



Transit 2030 Ridership Goals and Progress



Transit

Major Transit Issues

- Demand for service increasing
- Declines in major revenue source (MVST)
- Projected operating costs exceed projected revenues
- Much land use not supportive of transit
- Congestion hinders fast, reliable transit MnPASS/managed lanes can help

2030

TRANSPORTATION

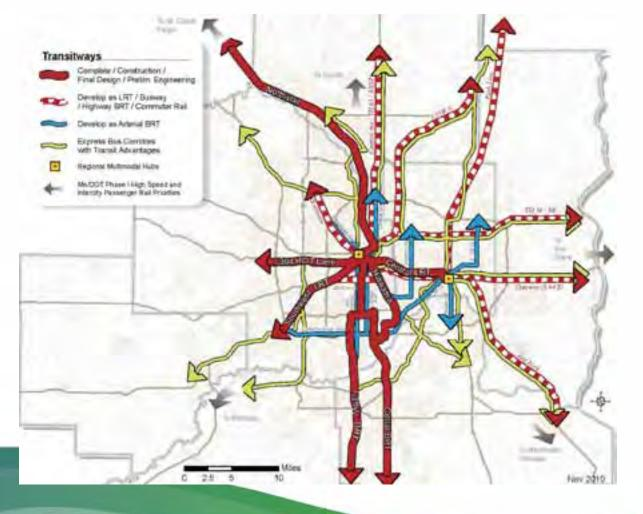
Policy Plan

Transit

Transitway Progress

- Northstar Commuter rail opened in late 2009
- Central Corridor LRT nearing full-funding grant agreement
- Southwest Corridor designated as LRT; beginning preliminary engineering and environmental impact work
- Other transitways continuing analysis

Transit 2030 Transitways Map



Transit

Transitway development potential:

- Completion of the Central Corridor LRT and Southwest LRT lines, followed by two additional LRT lines between 2020 and 2030
- 1 additional commuter rail line (2020-30)
- 4 station-to-station BRT lines (two by 2020, two more by 2030)
- 9 arterial BRT services

Transit

Transit plan costs and revenues

Costs	Maintain	Expand	Total
Capital 2011-20	\$700 million	\$2.4 - 2.85 billion	\$3.1 - \$3.55 billion
Capital 2021-30	\$700 million	\$2.3 - \$2.65 billion	\$3 - \$3.35 billion
2020 Annual Operating Subsidy	\$280 million	\$75 - \$100 million	\$355 - \$385 million
2030 Annual Operating Subsidy	\$280 million	\$195 - \$235 million	\$475 - \$515 million

<u>Notes</u>

- Revenue and cost estimates are calculated in 2010 dollars.
- Regular bus system and bus transitway expansion operating costs are not fully funded.

Freight

- Freight and goods movement is essential to the regional and state economies
- Primary freight issues:
 - Freight congestion on highways and railroads
 - Rising fuel costs
 - Freight safety and security
- Recommendations include joint freight study with Mn/DOT in 2012

2030

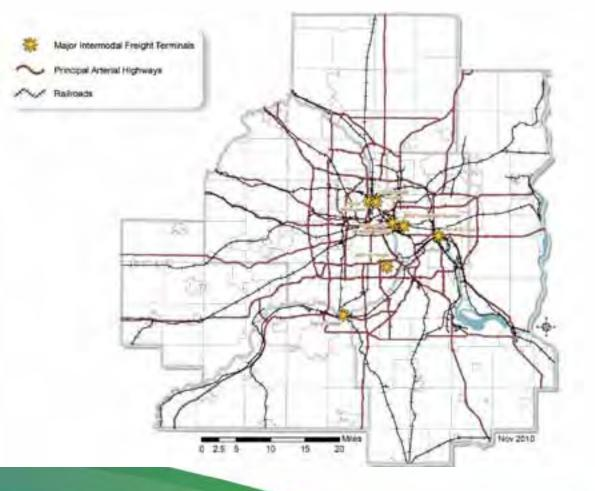
TRANSPORTATION

Policy Plan

Freight Average Daily Truck Traffic



Freight Regional Freight System



Pedestrians & Bicyclists

- Bicycling rate is up, yet barriers still exist
- Good pedestrian environment essential to transit success
- Accessibility for persons with disabilities
- Highways create barriers for pedestrians
- Bicycling shows promise as option for short trips

Pedestrians & Bicyclists

Recommendations

- Connections to transit
- Removals of barriers
- Safety improvements
- Bike/pedestrian accommodations on road construction projects
- Regional bicycle system inventory/master study
- Prepare regional signage and wayfinding plan
- Complete Streets components

Aviation

Aviation Plan

- New 2030 Forecast
- Incorporates results of technical evaluation
- Keeps current functional classifications
- Changes role of Forest Lake airport



Aviation

Aviation Plan

- Region is well served by existing general aviation airports – no new airports planned (search area eliminated)
- New Long-term Comprehensive Plans for Minneapolis-St. Paul International, and for 3 reliever airports
- Updates appendices

For More Information

- Full text of the plan is available at www.metrocouncil.org.
- CDs and printed copies are available from the Regional Data Center
 - Phone: 651-602-1140
 FAX: 651-602-1464
 E-Mail: data.center@metc.state.mn.us