



View looking east from the EB I-694 on-ramp toward proposed TPSS BL410 site





View of existing vegetation from the EB I-694 on-ramp View looking north from Lakeland Ave

- Located adjacent to the EB I-694 on-ramp, at the end of a cul-de-sac
- Existing residential homes are set back from the street frontage
- Flat terrain with minimal tree canopy on the existing site

DESIGN APPROACH

- Orient site parallel to on-ramp to minimize view from residence
- Provide space between the proposed cul-de-sac and TPSS site for future trail
- Provide a transparent enclosure and maintain the existing vegetation to screen the site from the adjacent residential property



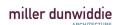
BLUE LINE LRT EXTENSION

CITY OF BROOKLYN PARK TPSS BL410 - I-694 SITE CONTEXT AND DESIGN APPROACH





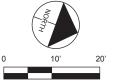






CITY OF BROOKLYN PARK TPSS BL410 - I-694 PROPOSED SITE PLAN

Rev 0 03/28/2017

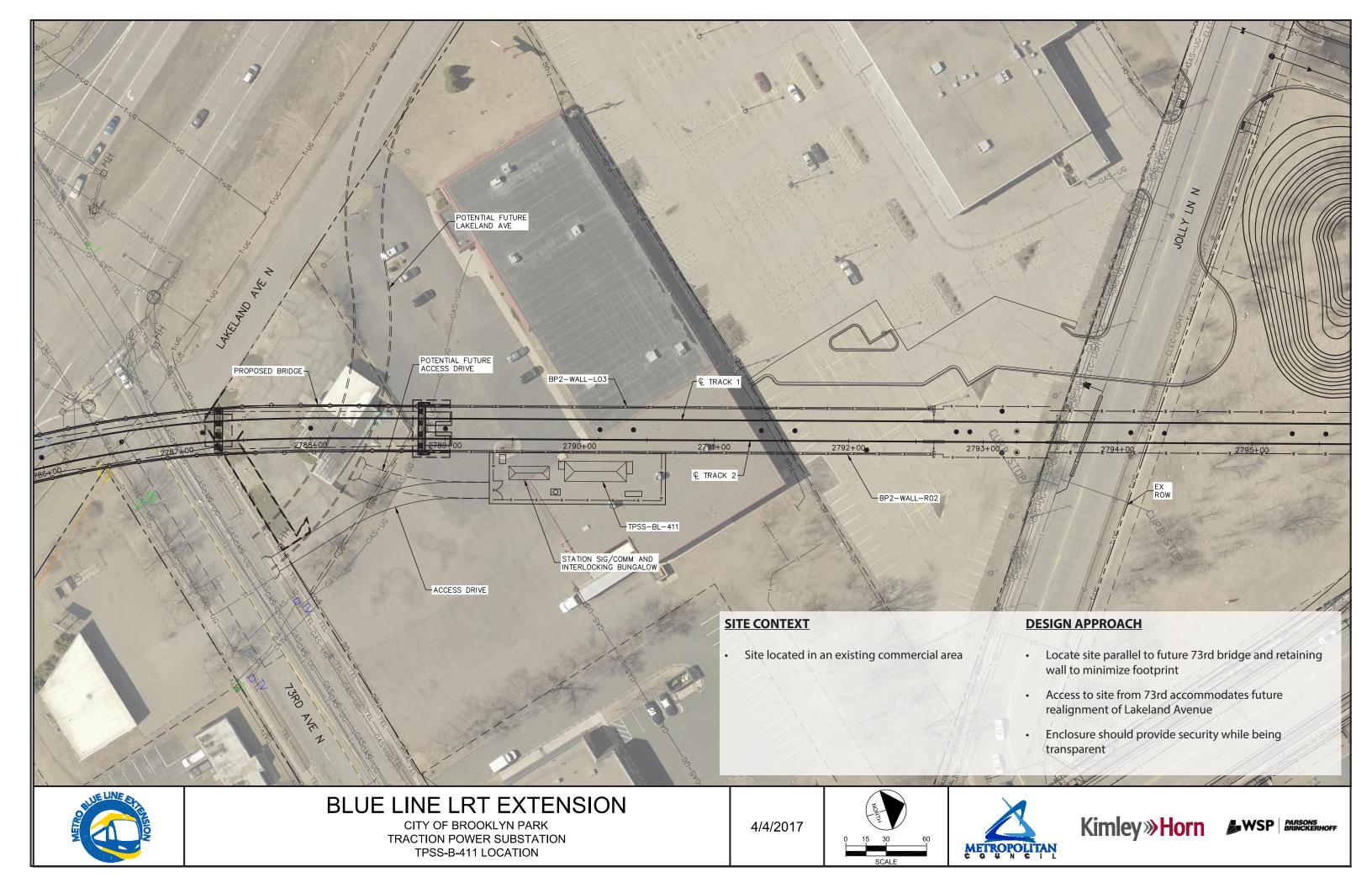




Kimley » Horn SRE miller dunwiddie

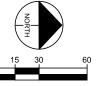






CITY OF BROOKLYN PARK TRACTION POWER SUBSTATION TPSS-BL-412 LOCATION















View looking south from West Broadway Ave toward proposed TPSS BL412 site



View looking south from West Broadway Ave



Existing vegetation buffer

- Site located adjacent to existing church storage
- Existing vegetation located along the property line between the church property and site

DESIGN APPROACH

- Orient building perpendicular to West Broadway and minimize site footprint to lessen views from roadway
- Locate site setback from roadway to accommodate shared-use trail and future proposed right of way
- Enclosure should provide security while being transparent
- Maintain existing vegetation to screen view from the church property. Use overstory and evergreen trees to screen views from West Broadway and the north




BLUE LINE LRT EXTENSION

CITY OF BROOKLYN PARK TPSS BL412 - SHINGLE CREEK SITE CONTEXT AND DESIGN APPROACH













View looking north from 89th Ave N toward proposed TPSS BL413 site



View looking west on 89th Ave N



View of existing Setzler Pond

- Located adjacent to Setzler Pond, between civic and commercial uses
- Existing overhead power lines run east/west along 89th Ave

DESIGN APPROACH

- Orient site parallel to 89th Ave to lessen impacts to Setzler Pond and views from West Broadway Ave
- Overstory and evergreen trees and naturalizing shrubs restore the pond edge and screen the site from West **Broadway Ave**
- Provide transparent enclosure to allow views through the site and into the Setzler Pond



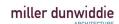
BLUE LINE LRT EXTENSION

CITY OF BROOKLYN PARK TPSS BL413 - 89TH AVE N SITE CONTEXT AND DESIGN APPROACH



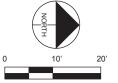








TPSS BL413 - 89TH AVE N PROPOSED SITE PLAN





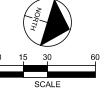






Mar. 29 2017 08:39 am H:\BPO\550_Desian_Consultant\CAD\000—0VERALL\PE\EXH

CITY OF BROOKLYN PARK TRACTION POWER SUBSTATION TPSS-BL-414 LOCATION













View looking northwest from West Broadway Ave toward proposed TPSS BL414 site



View looking east from the northside of 94th Ave N



View looking north from the southside of 94th Ave N

- Site located along West Broadway Ave, adjacent to commercial uses
- Existing vegetation is naturalized and unmaintained with limited canopy
- Consistent 10-foot buffer of mowed and maintained turf adjacent to West Broadway Ave
- Existing overhead power lines run north/south along West Broadway Ave

DESIGN APPROACH

- Orient site to minimize impacts to the existing wetland
- Proposed overstory and evergreen trees along the existing wetland and proposed BMP screen the site and enclosure
- Provide transparent enclosure to allow views through the site to the natural existing landscape



BLUE LINE LRT EXTENSION

CITY OF BROOKLYN PARK TPSS BL414 - 94TH AVE N SITE CONTEXT AND DESIGN APPROACH









View looking west from existing southbound West Broadway Ave toward proposed TPSS site BL415



View looking west from existing northbound West Broadway Ave toward proposed TPSS site BL415

- Terrain is relatively flat and undisturbed with natural vegetation and grasses
- Consistent +/- 10-foot buffer of mowed and maintained turf adjacent to West Broadway Ave
- Existing power lines run north/south along West Broadway Ave and cross to the east side of West Broadway near the proposed site

DESIGN APPROACH

- Locate site setback from West Broadway Ave adjacent to LRT guideway
- Orient site parallel to guideway to maintain space along West **Broadway Ave**
- Buffer views of the site from the roadway and share used trail with a combination of landform and proposed overstory and evergreen trees
- Provide a transparent enclosure that allows security for the site while maintaining sight lines at track crossing



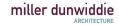
BLUE LINE LRT EXTENSION

CITY OF BROOKLYN PARK TPSS BL415 - OAK GROVE PARKWAY SITE CONTEXT AND DESIGN APPROACH



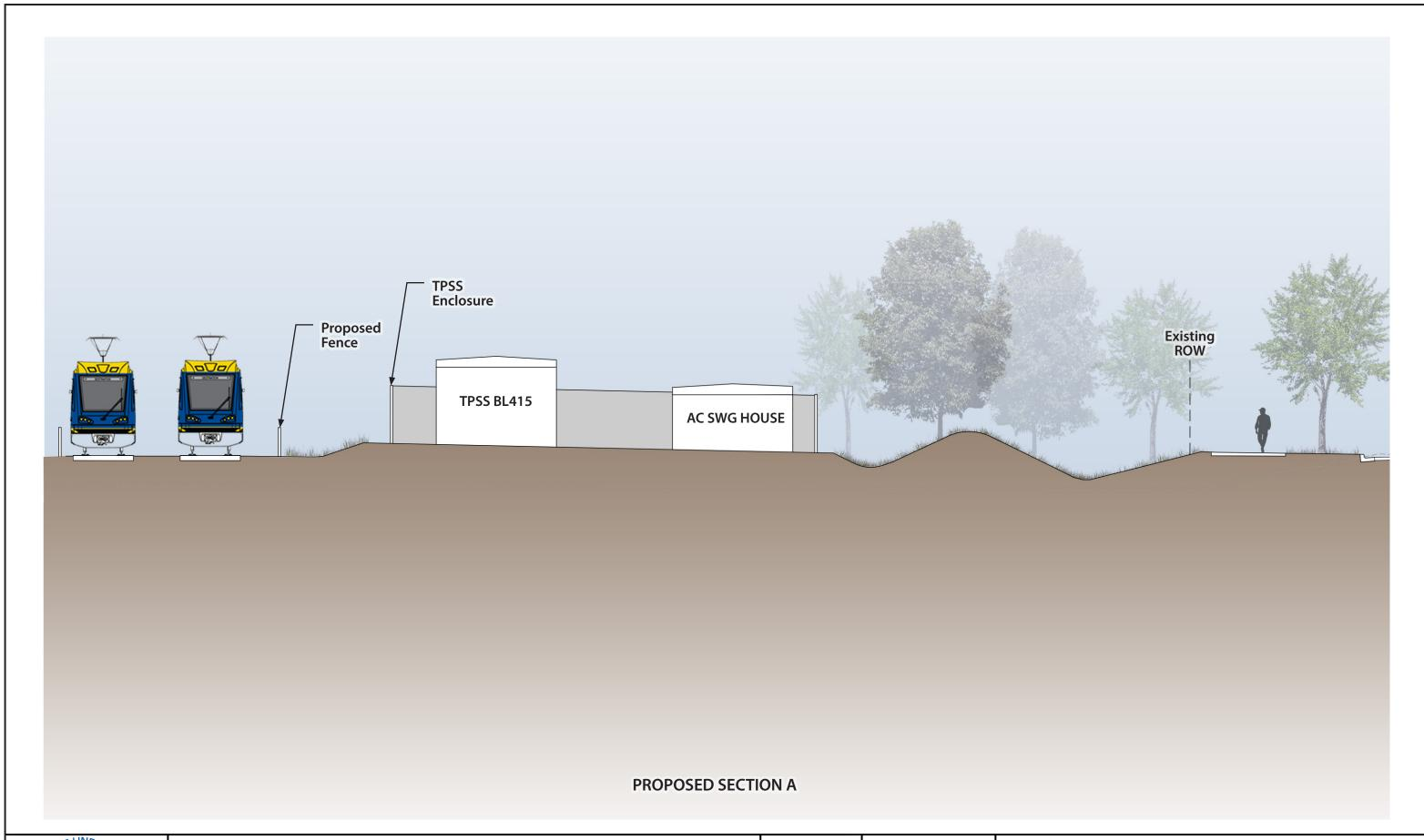






PROPOSED SITE PLAN

METROPOLITAN C O U N C I L





BLUE LINE LRT EXTENSION


CITY OF BROOKLYN PARK
TPSS BL415 - OAK GROVE PARKWAY
PROPOSED SECTION A

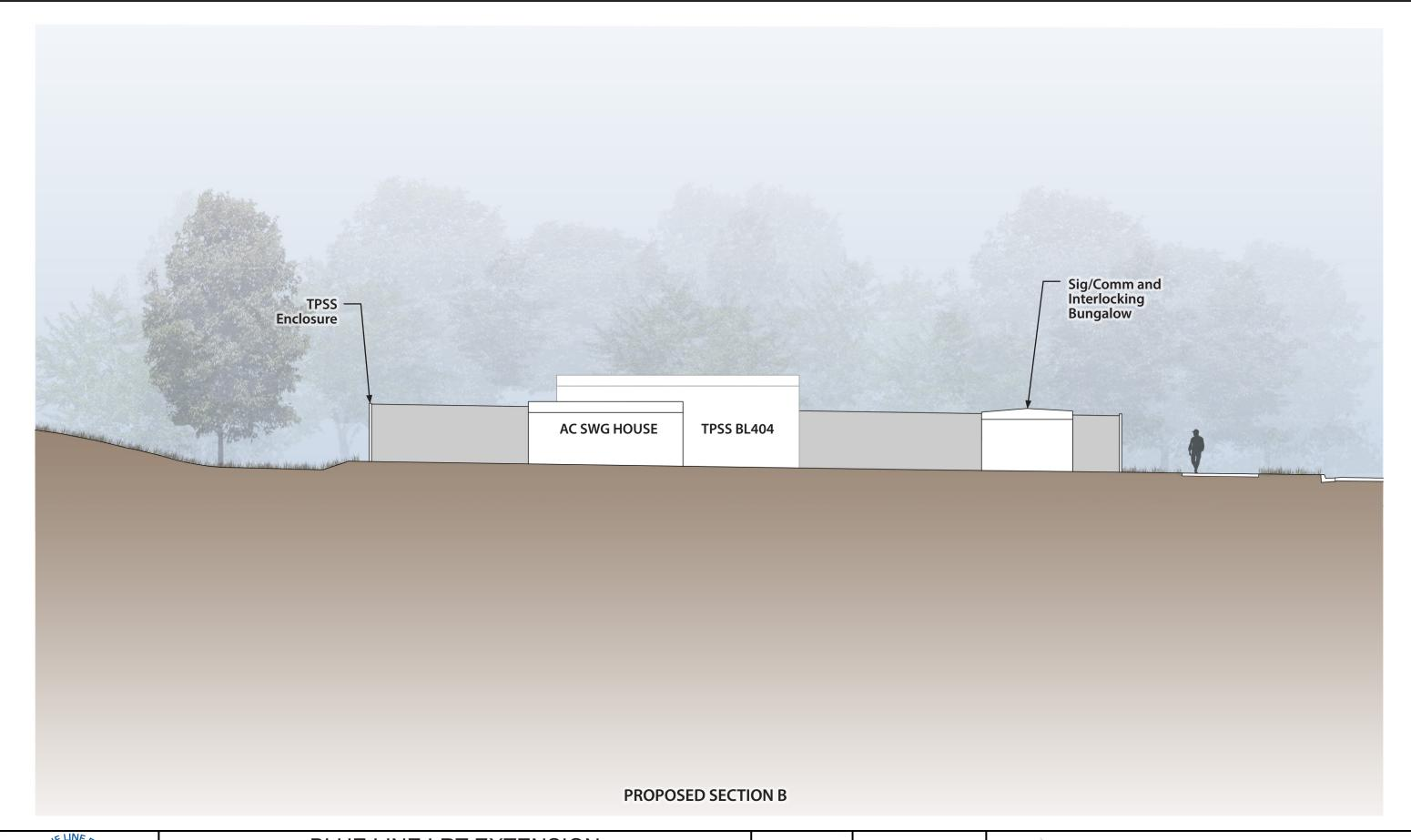














BLUE LINE LRT EXTENSION

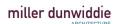
CITY OF BROOKLYN PARK
TPSS BL415 - OAK GROVE PARKWAY
PROPOSED SECTION B











Chain Link Enclosure - Metallic





Black vinyl-coated with 2" mesh

Composite Enclosure - Non-Metallic



63rd Avenue in Brooklyn Park



Public Works building in Crystal

