

Application

19834 - 2024 Transit Expansion

20237 - Metro Transit Micro - G Line Expansion Regional Solicitation - Transit and TDM Projects

Status: Submitted

Submitted Date: 12/15/2023 3:13 PM

Primary Contact

Feel free to edit your profile any time your information changes. Create your own personal alerts using My Alerts.

Name:* He/him/his Ben

Pronouns First Name Middle Name Last Name

Picone

Ext.

Title: Transit Planner

Department: Service Development

Email: ben.picone@metrotransit.org

Address: 560 6th Ave N.

* Minneapolis Minnesota 55411

City State/Province Postal Code/Zip

Phone:* 612-349-7679

Phone Ext.

Fax:

What Grant Programs are you most interested in? Regional Solicitation - Transit and TDM Projects

Organization Information

Name: Metro Transit

Jurisdictional Agency (if different):

Organization Type:

Metropolitan Council

Organization Website:

Address: 560 Sixth Avenue North

* Minneapolis Minnesota 55411

City State/Province Postal Code/Zip

County: Hennepin

Phone:* 651-602-1000

Fax:

PeopleSoft Vendor Number METROTRANSIT

Project Information

Project Name Metro transit micro - G Line Expansion

Primary County where the Project is Located Dakota

Cities or Townships where the Project is Located: Mendota Heights, Mendota, Lilydale, West St. Paul, Inver Grove Heights

Jurisdictional Agency (If Different than the Applicant):

type of improvement, etc.)

Brief Project Description (Include location, road name/functional class, Metro Transit micro is an on demand microtransit service planned and operated by Metro Transit. Currently a pilot in North Minneapolis, Metro Transit micro allows riders to book rides between points within a set boundary using a smart phone application. Riders with similar origins and destinations are pooled together in an ADA accessible minibus and brought to their destinations.

> This expansion of Metro Transit micro will be a new, self-contained zone directly connecting to the southern terminus of the METRO G Line at the Dakota County Northern Service Center. The area will cover portions of the cities of Mendota Heights, Mendota, Lilydale, West St. Paul, and Inver Grove Heights and will serve areas with land use patterns and density levels that are difficult to serve with fixed route service. Metro Transit micro will give current transit riders more destinations when arriving to the area via the METRO G Line and provide new service for areas previously inaccessible by public transit. Data gathered from this microtransit service can provide valuable insight into travel patterns and inform future potential fixed route service.

(Limit 2,800 characters; approximately 400 words)

TRANSPORTATION IMPROVEMENT PROGRAM (TIP) DESCRIPTION - will be used in TIP Provide operating and capital funds for Metro Transit micro on demand transit if the project is selected for funding. See MnDOT's TIP description guidance. service in West St. Paul and other surrounding suburbs.

Include both the CSAH/MSAS/TH references and their corresponding street names in the TIP Description (see Resources link on Regional Solicitation webpage for examples).

Project Length (Miles)

17.4

to the nearest one-tenth of a mile

Project Funding

Are you applying for competitive funds from another source(s) to implement this project?

If yes, please identify the source(s)

Federal Amount \$3,986,532.80 Match Amount \$996,633.20

Minimum of 20% of project total

Project Total \$4.983.166.00

For transit projects, the total cost for the application is total cost minus fare revenues.

Match Percentage 20.0%

Minimum of 20%

Compute the match percentage by dividing the match amount by the project total

Source of Match Funds Metro Transit operating funds

A minimum of 20% of the total project cost must come from non-federal sources; additional match funds over the 20% minimum can come from other federal sources

Preferred Program Year

Select one: 2028, 2029

Select 2026 or 2027 for TDM and Unique projects only. For all other applications, select 2028 or 2029.

Additional Program Years: 2026, 2027

Select all years that are feasible if funding in an earlier year becomes available.

For All Projects

Identify the Transit Market Areas that the project serves: 2, 3, 4

See the "Transit Connections" map generated at the beginning of the application process.

For Park-and-Ride and Transit Station Projects Only

County, City, or Lead Agency

Zip Code where Majority of Work is Being Performed

(Approximate) Begin Construction Date

(Approximate) End Construction Date

Name of Park and Ride or Transit Station:

e.g., MAPLE GROVE TRANSIT STATION

TERMINI: (Termini listed must be within 0.3 miles of any work)

From:

(Intersection or Address)

(Intersection or Address)

Or At:

(Intersection or Address)

Primary Types of Work

Examples: GRADE, AGG BASE, BIT BASE, BIT SURF, SIDEWALK, CURB AND GUTTER, STORM SEWER, SIGNALS, LIGHTING, GUARDRAIL, BIKE PATH, PED RAMPS, PARK AND RIDE, ETC.

Requirements - All Projects

All Projects

1. The project must be consistent with the goals and policies in these adopted regional plans: Thrive MSP 2040 (2014), the 2040 Transportation Policy Plan (2018), the 2040 Regional Parks Policy Plan (2018), and the 2040 Water Resources Policy Plan (2015).

Check the box to indicate that the project meets this requirement.

Yes

2. The project must be consistent with the 2040 Transportation Policy Plan. Reference the 2040 Transportation Plan goals, objectives, and strategies that relate to the project.

Briefly list the goals, objectives, strategies, and associated pages:

Goal A: Transportation System Stewardship (2040 TPP 2.02)

Objective: Operate regional transportation system to efficiently and cost effectively connect people and freight to destinations

Strategies: A1, A2, A3

Goal C: Access to Destinations (2040 TPP 2.10)

Objectives: Increase availability of multimodal options. Increase travel time reliability and predictability for travel on transit systems. Increase transit ridership and mode share. Improve multimodal options for people of all ages and abilities, particularly for historically underrepresented populations.

Strategies: C1, C4, C11, C14

Goal D: Competitive Economy (2040 TPP 2.26)

Objectives: Improve multimodal access to regional job concentrations. Invest in a multimodal transportation system to attract and retain businesses and residents.

Strategies: D1, D3, D4

Goal E: Healthy Environment (2040 TPP 2.30)

Objectives: Reduce transportation related air emissions. Increase the availability and attractiveness of transit, bicycling, and walking to encourage healthy communities and active car-free lifestyles.

Strategies: E1, E3

Linit 2,800 characters; approximately 400 words

^{3.} The project or the transportation problem/need that the project addresses must be in a local planning or programming document. Reference the name of the appropriate comprehensive plan, regional/statewide plan, capital improvement program, corridor study document [studies on trunk highway must be approved by the Minnesota Department of Transportation and the Metropolitan Council], or other official plan or program of the applicant agency [includes Safe Routes to School Plans] that the project is included in and/or a transportation problem/need that the project addresses.

List the applicable documents and pages: Unique projects are exempt Dakota County 2040 Plan, Chapter 8: Transit and Transitways, p. 8-18, 8-19 from this qualifying requirement because of their innovative nature.

Dakota County Regional Chamber of Commerce, Better Transit Service for Dakota County Employers and Residents: 2020 Needs and Recommendations

Twin Cities Public Transit and Human Services Transportation Coordinated Plan (Feb 2020), p. 31-32 - Mobility and Communication, Training, and Organizational Support; p. 33-39 - Strategies

Metro Transit Stronger, Better 2023 Strategic Plan, Core Element 3: Fostering Innovation p. 10

Putting the Promise of Olmstead into Practice: Minnesota?s Olmstead Plan, p. 65? Transportation

Linit 2,800 characters, approximately 400 words

4. The project must exclude costs for studies, preliminary engineering, design, or construction engineering. Right-of-way costs are only eligible as part of transit stations/stops, transit terminals, park-and-ride facilities, or pool-and-ride lots. Noise barriers, drainage projects, fences, landscaping, etc., are not eligible for funding as a standalone project, but can be included as part of the larger submitted project, which is otherwise eligible. Unique project costs are limited to those that are federally eligible.

Check the box to indicate that the project meets this requirement.

. . .

5. Applicant is a public agency (e.g., county, city, tribal government, transit provider, etc.) or non-profit organization (TDM and Unique Projects applicants only). Applicants that are not State Aid cities or counties in the seven-county metro area with populations over 5,000 must contact the MnDOT Metro State Aid Office prior to submitting their application to determine if a public agency sponsor is required.

Check the box to indicate that the project meets this requirement.

Yes

6. Applicants must not submit an application for the same project elements in more than one funding application category.

Check the box to indicate that the project meets this requirement.

Yes

7. The requested funding amount must be more than or equal to the minimum award and less than or equal to the maximum award. The cost of preparing a project for funding authorization can be substantial. For that reason, minimum federal amounts apply. Other federal funds may be combined with the requested funds for projects exceeding the maximum award, but the source(s) must be identified in the application. Funding amounts by application category are listed below in Table 1. For unique projects, the minimum award is \$500,000 and the maximum award is the total amount available each funding cycle (approximately \$4,000,000 for the 2024 funding cycle).

Transit Expansion: \$500,000 to \$7,000,000 Transit Modernization: \$500,000 to \$7,000,000

Travel Demand Management (TDM): \$100,000 to \$500,000

Check the box to indicate that the project meets this requirement.

Yes

8. The project must comply with the Americans with Disabilities Act (ADA).

Check the box to indicate that the project meets this requirement.

Yes

9. In order for a selected project to be included in the Transportation Improvement Program (TIP) and approved by USDOT, the public agency sponsor must either have a current Americans with Disabilities Act (ADA) self-evaluation or transition plan that covers the public right of way/transportation, as required under Title II of the ADA. The plan must be completed by the local agency before the Regional Solicitation application deadline. For future Regional Solicitation funding cycles, this requirement may include that the plan has undergone a recent update, e.g., within five years prior to application.

The applicant is a public agency that employs 50 or more people and has a completed ADA transition plan that covers the public right of way/transportation.

Yes

Date plan completed:

03/01/2021

Link to plan:

https://metrocouncil.org/About-Us/Publications-And-Resources/DIVERSITY-EQUITY/ADA-Transition-Plan.aspx

The applicant is a public agency that employs fewer than 50 people and has a completed ADA self-evaluation that covers the public right of way/transportation:

Date self-evaluation completed:

Link to plan:

Upload plan or self-evaluation if there is no link.

Upload as PDF

(TDM and Unique Project Applicants Only) The applicant is not a public agency subject to the self-evaluation requirements in Title II of the ADA.

10. The project must be accessible and open to the general public.

Check the box to indicate that the project meets this requirement.

Yes

11. The owner/operator of the facility must operate and maintain the project year-round for the useful life of the improvement. This includes assurance of year-round use of bicycle, pedestrian, and transit facilities, per FHWA direction established 8/27/2008 and updated 4/15/2019. Unique projects are exempt from this qualifying requirement.

Check the box to indicate that the project meets this requirement.

۷۵٥

12. The project must represent a permanent improvement with independent utility. The term ?independent utility? means the project provides benefits described in the application by itself and does not depend on any construction elements of the project being funded from other sources outside the regional solicitation, excluding the required non-federal match.

Projects that include traffic management or transit operating funds as part of a construction project are exempt from this policy.

Check the box to indicate that the project meets this requirement.

Yes

13. The project must not be a temporary construction project. A temporary construction project is defined as work that must be replaced within five years and is ineligible for funding. The project must also not be staged construction where the project will be replaced as part of future stages. Staged construction is eligible for funding as long as future stages build on, rather than replace, previous work.

Check the box to indicate that the project meets this requirement.

Yes

14. The project applicant must send written notification regarding the proposed project to all affected state and local units of government prior to submitting the application.

Check the box to indicate that the project meets this requirement.

Yes

Requirements - Transit and TDM Projects

For Transit Expansion Projects Only

1. The project must provide a new or expanded transit facility or service. Applications cannot include the reinstation of service to routes that were reduced or suspended as a result of the COVID-19 pandemic. Transit Expansion projects must be proposing expanded service beyond what existed prior to March 2020 service changes.

Check the box to indicate that the project meets this requirement.

Ye

2. The applicant must have the capital and operating funds necessary to implement the entire project and commit to continuing to fund the service or facility project beyond the initial three-year funding period for transit operating funds if the applicant continues the project.

Check the box to indicate that the project meets this requirement.

Yes

Transit Expansion and Transit Modernization projects only:

3. The project is not eligible for either capital or operating funds if the corresponding capital or operating costs have been funded in a previous solicitation. However, Transit Modernization projects are eligible to apply in multiple solicitations if new project elements are being added with each application. Each transit application must show independent utility and the points awarded in the application should only account for the improvements listed in the application.

Check the box to indicate that the project meets this requirement.

Yes

4. The applicant must affirm that they are able to implement a Federal Transit Administration (FTA) funded project in accordance with the grant application, Master Agreement, and all applicable laws and regulations, using sound management practices. Furthermore, the applicant must certify that they have the technical capacity to carry out the proposed project and manage FTA grants in accordance with the grant agreement, sub recipient grant agreement (if applicable), and with all applicable laws. The applicant must certify that they have adequate staffing levels, staff training and experience, documented procedures, ability to submit required reports correctly and on time, ability to maintain project equipment, and ability to comply with FTA and grantee requirements.

Check the box to indicate that the project meets this requirement.

Yes

Travel Demand Management projects only:

The applicant must be properly categorized as a subrecipient in accordance with 2CFR200.330.

Check the box to indicate that the project meets this requirement.

The applicant must adhere to Subpart E Cost Principles of 2CFR200 under the proposed subaward.

Check the box to indicate that the project meets this requirement.

Specific Roadway Elements

| CONSTRUCTION PROJECT ELEMENTS/COST ESTIMATES | Cost |
|--|--------|
| Mobilization (approx. 5% of total cost) | \$0.00 |
| Removals (approx. 5% of total cost) | \$0.00 |
| Roadway (grading, borrow, etc.) | \$0.00 |
| Roadway (aggregates and paving) | \$0.00 |
| Subgrade Correction (muck) | \$0.00 |
| Storm Sewer | \$0.00 |
| Ponds | \$0.00 |
| Concrete Items (curb & gutter, sidewalks, median barriers) | \$0.00 |
| Traffic Control | \$0.00 |
| Striping | \$0.00 |
| Signing | \$0.00 |
| Lighting | \$0.00 |
| Turf - Erosion & Landscaping | \$0.00 |

| Specific Bicycle and Pedestrian Elements CONSTRUCTION PROJECT ELEMENTS/COST ESTIMATES | Cost |
|--|--------|
| Totals | \$0.00 |
| Other Roadway Elements | \$0.00 |
| Roadway Contingencies | \$0.00 |
| RR Crossing | \$0.00 |
| Other Natural and Cultural Resource Protection | \$0.00 |
| Wetland Mitigation | \$0.00 |
| Traffic Signals | \$0.00 |
| Noise Wall (not calculated in cost effectiveness measure) | \$0.00 |
| Retaining Walls | \$0.00 |
| Bridge | \$0.00 |

| CONSTRUCTION PROJECT ELEMENTS/COST ESTIMATES | Cost |
|--|--------|
| Path/Trail Construction | \$0.00 |
| Sidewalk Construction | \$0.00 |
| On-Street Bicycle Facility Construction | \$0.00 |
| Right-of-Way | \$0.00 |
| Pedestrian Curb Ramps (ADA) | \$0.00 |
| Crossing Aids (e.g., Audible Pedestrian Signals, HAWK) | \$0.00 |
| Pedestrian-scale Lighting | \$0.00 |
| Streetscaping | \$0.00 |
| Wayfinding | \$0.00 |
| Bicycle and Pedestrian Contingencies | \$0.00 |
| Other Bicycle and Pedestrian Elements | \$0.00 |
| Totals | \$0.00 |

Specific Transit and TDM Elements

| CONSTRUCTION PROJECT ELEMENTS/COST ESTIMATES | Cost |
|---|----------------|
| Fixed Guideway Elements | \$0.00 |
| Stations, Stops, and Terminals | \$0.00 |
| Support Facilities | \$0.00 |
| Transit Systems (e.g. communications, signals, controls, fare collection, etc.) | \$0.00 |
| Vehicles | \$1,225,000.00 |
| Contingencies | \$0.00 |
| Right-of-Way | \$0.00 |
| Other Transit and TDM Elements | \$0.00 |
| Totals | \$1,225,000.00 |

Transit Operating Costs

Number of Platform hours 54960.0 Cost Per Platform hour (full loaded Cost) \$70.00 **Subtotal** \$3,847,200.00 \$0.00

Other Costs - Administration, Overhead, etc.

PROTECT Funds Eligibility

One of the newfederal funding sources is Promoting Resilient Operations for Transformative, Efficient, and Cost-Saving Transportation (PROTECT). Please describe which specific elements of your project and associated costs out of the Total TAB-Eligible Costs are eligible to receive PROTECT funds. Examples of potential eligible items may include: storm sewer, ponding, erosion control/landscaping, retaining walls, new bridges over floodplains, and road realignments out of floodplains.

INFORMATION: Promoting Resilient Operations for Transformative, Efficient, and Cost-Saving Transportation (PROTECT) Formula Program Implementation Guidance (dot.gov).

Response:

Totals

Total Cost \$5,072,200.00 **Construction Cost Total** \$1,225,000.00 Transit Operating Cost Total \$3,847,200.00 Post-Secondary Enrollment within 1/4 (bus stop) or 1/2 mile (transitway station) buffer

Existing employment outside of the 1/4 or 1/2 mile buffer to be served by shuttle service (Letter of Commitment required)

Upload the "Letter of Commitment"

Please upload attachment in PDF form

Existing Post-Secondary Enrollment outside of the 1/4 or 1/2 mile buffer to be served by shuttle service (Letter of Commitment required)

Upload the "Letter of Commitment"

Please upload attachment in PDF form

Explanation of last-mile service, if necessary:

(Limit 1,400 characters; approximately 200 words)

Upload Map

Please upload attachment in PDF form

1702574060917 G Line Regional Economy.pdf

Measure B: Transit Ridership

Existing transit routes directly connected to the project

Select all routes that apply

Planned Transitways directly connected to the project (mode and alignment determined and identified in the Current Revenue Scenario of the 2040 TPP)

Select all transitways that apply.

Upload Map

Please upload attachment in PDF form

62, 68, 75, 436, 446, 489

METRO G Line (Rice/Robert St Arterial BRT)

1702478463616_G Line Transit Connections.pdf

Response

Met Council Staff Data Entry Only

Average number of weekday trips

0

A Measure: Usage

Service Type

New Annual Ridership (Integer Only)

Assumptions Used:

(Limit 2,800 characters; approximately 400 words)

Describe Methodology: How Park-and-Ride and Express Route Projections were calculated, which Urban and Suburban Local Route(s) were selected, and how the third year of service was estimated Urban and Suburban Local Routes

32976

Ridership was estimated using standards based on peer suburban microtransit services in the region. As a new market, the zone was also projected to take time for riders to adapt to new transportation options.

For the month of October, the current Metro Transit micro zone had an PPISH rate of 4.5. The new zone, in contrast is providing new transit service to a suburban market with previously limited to no service. Vehicles will also need to travel larger distances for each trip to accommodate existing land use. As such, Metro Transit estimates ridership in this new market to begin at 1.8 PPISH.

18,320 annual service hours x 1.8 PPISH = 32,976 rides per year

(Limit 2,800 characters; approximately 400 words)

Measure A: Engagement

- i. Describe any Black, Indigenous, and People of Color populations, low-income populations, disabled populations, youth, or older adults within a ½ mile of the proposed project. Describe how these populations relate to regional context. Location of affordable housing will be addressed in Measure C.
- ii. Describe how Black, Indigenous, and People of Color populations, low-income populations, persons with disabilities, youth, older adults, and residents in affordable housing were engaged, whether through community planning efforts, project needs identification, or during the project development process.
- iii. Describe the progression of engagement activities in this project. A full response should answer these questions:
 - 1. What engagement methods and tools were used?
 - 2. How did you engage specific communities and populations likely to be directly impacted by the project?
 - 3. What techniques did you use to reach populations traditionally not involved in community engagement related to transportation projects?
 - 4. How were the project?s purpose and need identified?
 - 5. How was the community engaged as the project was developed and designed?
 - 6. How did you provide multiple opportunities for of Black, Indigenous, and People of Color populations, Iow-income populations, persons with disabilities, youth, older adults, and residents in affordable housing to engage at different points of project development?
 - 7. How did engagement influence the project plans or recommendations? How did you share back findings with community and re-engage to assess responsiveness of these changes?
 - 8. If applicable, how will NEPA or Title VI regulations will guide engagement activities?

Response:

Systemwide, Metro Transit is in the process of engaging cities, counties, and residents of the Twin Cities metro area to understand changing travel needs post-pandemic and shape the direction of the region's transit system through 2027. During engagement in 2023, this has included broader questions of values, such as weighing allocation of resources, aimed at helping the organization in setting priorities for transit service. This included techniques such as in-person interviews at transit stations and community centers as well as online survey tools.

In the first half of 2024, engagement will become more targeted and involved feedback on specific route and service concepts. In both of these phases, microtransit plays an important role in the conversation. Extensive, targeted engagement was also conducted with Met Council long-range guiding plans, including the Twin Cities Public Transit and Human Services Transportation Coordinated Plan and the Minnesota Olmstead Plan.

Network Now included in-person engagement events at transit-accessible locations spread across the entire metro. Specific areas were chosen to be inclusive to historically under-represented communities, including the Rondo and Sun Ray public libraries. Organizations with ties to high need communities, such as social service focused non-profit organizations, were directly involved as well, with Metro Transit staff attending these organizations' meetings and gathering feedback.

Future engagement is planned for the METRO G Line Phase 2, which travels from the northern terminus in Little Canada down Rice St through downtown St. Paul, and terminates in the proposed Metro Transit micro zone at the Dakota County Northern Service Center. Engagement will help Metro Transit staff understand riders' origins and destinations when traveling in and around this area and can help shape the bounds of the microtransit zone.

Engagement has been conducted outside of Metro Transit as well, helping to understand different perspectives on travel challenges differ throughout the region. For example, Dakota County conducted engagement for their 2040 plan specific to transportation and received over 1,300 in-person and online responses. The analysis identified a strong interest among residents and employers in microtransit to serve low density areas with transit needs.

Though there are no areas of concentrated poverty within the proposed zone, the service will provide essential transportation for populations who lack access to transportation today. Over 49% of households have access to one or fewer vehicles. The area is also home to a higher senior population than the region, with 21.9% of residents above the age of 65.

(Limit 2,800 characters; approximately 400 words):

Describe the project?s benefits to Black, Indigenous, and People of Color populations, low-income populations, children, people with disabilities, youth, and older adults. Benefits could relate to:

- ? pedestrian and bicycle safety improvements;
- 2 public health benefits:
- ? direct access improvements for residents or improved access to destinations such as jobs, school, health care, or other;
- ? travel time improvements;
- ? gap closures.
- ? new transportation services or modal options;
- ? leveraging of other beneficial projects and investments;
- ? and/or community connection and cohesion improvements.

This is not an exhaustive list. A full response will support the benefits claimed, identify benefits specific to Disadvantaged communities residing or engaged in activities near the project area, identify benefits addressing a transportation issue affecting Disadvantaged communities specifically identified through engagement, and substantiate benefits with data.

Acknowledge and describe any negative project impacts to Black, Indigenous, and People of Color populations, low-income populations, children, people with disabilities, youth, and older adults. Describe measures to mitigate these impacts. Unidentified or unmitigated negative impacts may result in a reduction in points.

Below is a list of potential negative impacts. This is not an exhaustive list.

- ? Decreased pedestrian access through sidewalk removal / narrowing, placement of barriers along the walking path, increase in auto-oriented curb cuts, etc.
- ? Increased speed and/or ?cut-through? traffic.
- ? Removed or diminished safe bicycle access.
- ? Inclusion of some other barrier to access to jobs and other destinations.

Response:

The southern end of the METRO G Line contains a high number of job opportunities, but built form makes it difficult for workers accessing the area without a vehicle to navigate. Currently, the area has few high-quality pedestrian facilities, and the width of Robert Street presents a large barrier to safely crossing the road. Microtransit can help overcome these challenges by bringing riders to these retail areas. Residents living within the proposed Metro Transit micro zone will also be able to easily connect to the METRO G Line at the Dakota County Northern Service Center, which allows them to access the greater transit network. This provides opportunities for residents to access jobs, retail, healthcare, and higher education facilities throughout the region without the need to drive a vehicle. Residents with vehicles who are choice transit riders will have more appealing and realistic opportunities to choose transit over a single occupancy vehicle, providing congestion relief and an environmental benefit to the city and region as a whole.

Seniors or riders with mobility challenges also appreciate the ability for microtransit to overcome barriers that would otherwise prevent them from utilizing transit. While not a need-dependent service like metro mobility, microtransit is able to provide opportunities for riders who have mobility needs but do not qualify for full ADA services. Adverse conditions, such as icy conditions in winter or lack of pedestrian facilities, can be mitigated by on demand transit services such as Metro Transit micro.

The proposed microtransit zone will help riders overcome physical barriers that prevent them from accessing other parts of their cities. Highways 494, 35E, and 62 all cut through neighborhoods in this area, isolating residents from the rest of the city. With this microtransit overlay, these barriers are alleviated and allow residents and visitors to access all areas of the city.

(Limit 2,800 characters; approximately 400 words):

Measure C: Affordable Housing Access

Describe any affordable housing developments? existing, under construction, or planned? within ½ mile of the proposed project. The applicant should note the number of existing subsidized units, which will be provided on the Socio-Economic Conditions map. Applicants can also describe other types of affordable housing (e.g., naturally-occurring affordable housing, manufactured housing) and under construction or planned affordable housing that is within a half mile of the project. If applicable, the applicant can provide self-generated PDF maps to support these additions. Applicants are encouraged to provide a self-generated PDF map describing how a project connects affordable housing residents to destinations (e.g., childcare, grocery stores, schools, places of worship).

Describe the project?s benefits to current and future affordable housing residents within ½ mile of the project. Benefits must relate to affordable housing residents. Examples may include:

- ? specific direct access improvements for residents
- ? improved access to destinations such as jobs, school, health care or other;
- ? new transportation services or modal options;
- ? and/or community connection and cohesion improvements.

This is not an exhaustive list. Since residents of affordable housing are more likely not to own a private vehicle, higher points will be provided to roadway projects that include other multimodal access improvements. A full response will support the benefits claimed, identify benefits specific to residents of affordable housing, identify benefits addressing a transportation issue affecting residents of affordable housing specifically identified through engagement, and substantiate benefits with data.

Response:

Affordable housing exists scattered throughout the service area, but without a concentration in specific areas, it is difficult to serve with traditional fixed route service. Instead, the flexible nature of microtransit allows coverage for all affordable housing within the area. This also allows for transit access for residents even outside of traditional work commute trips. With strong connections to the all-day, high-frequency METRO G Line, the proposed project will improve access to a large number of destinations, including healthcare, higher education, and jobs, within and outside the microtransit area. Throughout the proposed service area, there are over 2,900 publicly subsidized rental housing units.

A microtransit service such as Metro Transit micro allows the city and potential developers of affordable housing to have increased flexibility in where to locate their developments. As the service covers the entire city, affordable housing can still be served by public transit even when not placed along a major corridor. In addition to this, developers also may have more options in how they develop their housing, including reducing the number of parking spaces to reduce costs. The presence of transit service in an area provides essential services to current affordable housing units and enables the building of future developments.

(Linit 2,800 characters; approximately 400 words):

Measure D: BONUS POINTS

Project is located in an Area of Concentrated Poverty:

Project?s census tracts are above the regional average for population in poverty or population of color (Regional Environmental Justice Area):

Project located in a census tract that is below the regional average for population in poverty or populations of color (Regional Environmental Justice Area):

Upload the ?Socio-Economic Conditions? map used for this measure.

1702478657341 G Line Socio-Economic Conditions.pdf

Measure A: Daily Emissions Reduction

| New Daily Transit Riders (Integer Only) | 90 |
|--|----------|
| Distance from Terminal to Terminal (Miles) | 17.4 |
| VMT Reduction | 1566.0 |
| CO Reduced | 3742.74 |
| NOx Reduced | 250.56 |
| CO2e Reduced | 574096.0 |
| PM2.5 Reduced | 7.83 |
| VOCs Reduced | 46.98 |
| Total Emissions Reduced | 578144.0 |

Measure A: Roadway, Bicycle, and Pedestrian Improvements

Response

All Metro Transit micro vehicles are both ADA accessible and equipped with bike racks, which allows riders to bring their bicycle with them from their origin to their destination. Unlike traditional fixed route transit, on demand transit services like Metro Transit micro are particularly well-equipped to overcome areas with poor or not pedestrian facilities, such as the retail areas around Robert Street. While all transit riders begin and end their journey as a pedestrian, microtransit services limit the amount of walking or rolling a rider needs to do by coming close to their origin and delivering them near their destination. For areas with uncomfortable or unsafe walking conditions, this can mean the difference between taking a trip and not.

This area also contains a number of Regional Bicycle and Trail Network (RBTN) corridors, including Tier 1 and Tier 2 corridors. Crucially, this includes Tier 1 corridors in the form of bridges connecting to Minneapolis to the west and St. Paul to the north. Cyclists will be able to overcome gaps in the current network by utilizing Metro Transit micro and access the greater network of regional trails.

Transit Projects Not Requiring Construction

If the applicant is completing a transit application that is operations only, check the box and do not complete the remainder of the form. These projects will receive full points for the Risk Assessment.

Park-and-Ride and other transit construction projects require completion of the Risk Assessment below.

Check Here if Your Transit Project Does Not Require Construction

Yes

Measure A: Risk Assessment - Construction Projects

1. Public Involvement (20 Percent of Points)

Projects that have been through a public process with residents and other interested public entities are more likely than others to be successful. The project applicant must indicate that events and/or targeted outreach (e.g., surveys and other web-based input) were held to help identify the transportation problem, how the potential solution was selected instead of other options, and the public involvement completed to date on the project. The focus of this section is on the opportunity for public input as opposed to the quality of input. NOTE: A written response is required and failure to respond will result in zero points.

Multiple types of targeted outreach efforts (such as meetings or online/mail outreach) specific to this project with the general public and partner agencies have been used to help identify the project need.

100%

At least one meeting specific to this project with the general public has been used to help identify the project need.

50%

At least online/mail outreach effort specific to this project with the general public has been used to help identify the project need.

50%

No meeting or outreach specific to this project was conducted, but the project was identified through meetings and/or outreach related to a larger planning effort.

25%

No outreach has led to the selection of this project.

0%

Describe the type(s) of outreach selected for this project (i.e., online or in-person meetings, surveys, demonstration projects), the method(s) used to announce outreach opportunities, and how many people participated. Include any public website links to outreach opportunities.

Response:

(Limit 2,800 characters; approximately 400 words)

2. Layout (25 Percent of Points)

Layout includes proposed geometrics and existing and proposed right-of-way boundaries. A basic layout should include a base map (north arrow, scale; legend;* city and/or county limits; existing ROW, labeled; existing signals;* and bridge numbers*) and design data (proposed alignments; bike and/or roadway lane widths; shoulder width;* proposed signals;* and proposed ROW). An aerial photograph with a line showing the project?s termini does not suffice and will be awarded zero points. *If applicable

Layout approved by the applicant and all impacted jurisdictions (i.e., cities/counties/MnDOT. If a MnDOT trunk highway is impacted, approval by MnDOT must have occurred to receive full points. A PDF of the layout must be attached along with letters from each jurisdiction to receive points.

100%

A layout does not apply (signal replacement/signal timing, stand-alone streetscaping, minor intersection improvements). Applicants that are not certain whether a layout is required should contact Colleen Brown at MnDOT Metro State Aid? colleen.brown@state.mn.us.

100%

For projects where MnDOT trunk highways are impacted and a MnDOT Staff Approved layout is required. Layout approved by the applicant and all impacted local jurisdictions (i.e., cities/counties), and layout review and approval by MnDOT is pending. A PDF of the layout must be attached along with letters from each jurisdiction to receive points.

75%

Layout completed but not approved by all jurisdictions. A PDF of the layout must be attached to receive points.

50%

Layout has been started but is not complete. A PDF of the layout must be attached to receive points.

25%

Layout has not been started

0%

Attach Layout

Please upload attachment in PDF form

Additional Attachments

Please upload attachment in PDF form

3. Review of Section 106 Historic Resources (15 Percent of Points)

No known historic properties eligible for or listed in the National Register of Historic Places are located in the project area, and project is not located on an identified historic bridge

100%

There are historical/archeological properties present but determination of ?no historic properties affected? is anticipated.

100%

Historic/archeological property impacted; determination of ?no adverse effect? anticipated

80%

Historic/archeological property impacted; determination of ?adverse effect? anticipated

40%

Unsure if there are any historic/archaeological properties in the project area.

0%

Project is located on an identified historic bridge

4. Right-of-Way (25 Percent of Points)

Right-of-way, permanent or temporary easements, and MnDOT agreement/limited-use permit either not required or all have been acquired

Right-of-way, permanent or temporary easements, and/or MnDOT agreement/limited-use permit required - plat, legal descriptions, or official map complete

50%

Right-of-way, permanent or temporary easements, and/or MnDOT agreement/limited-use permit required - parcels identified

25%

Right-of-way, permanent or temporary easements, and/or MnDOT agreement/limited-use permit required - parcels not all identified

5. Railroad Involvement (15 Percent of Points)

No railroad involvement on project or railroad Right-of-Way agreement is executed (include signature page, if applicable)

100%

Signature Page

Please upload attachment in PDF form

Railroad Right-of-Way Agreement required; negotiations have begun

50%

Railroad Right-of-Way Agreement required; negotiations have not begun.

0%

Measure: Cost Effectiveness

Total Annual Operating Cost:\$1,252,722.00Total Annual Capital Cost of Project\$245,000.00Total Annual Project Cost\$1,497,722.00

Assumption Used:

Operating funds assume an hourly cost of \$70 and 18,320 annual hours of service, totaling \$1,282,400 in operating costs.

A \$0.90 per rider subsidy was assumed based on an average fare collected from Metro Transit riders in 2023. 40,000 estimated annual riders would result in \$29,678 a year in fare revenue. After removing this revenue from the operating costs, the adjusted total operating cost is \$1,252,722.

Capital costs assume the purchase of 7 medium duty vehicles with an estimate vehicle cost of \$175,000.

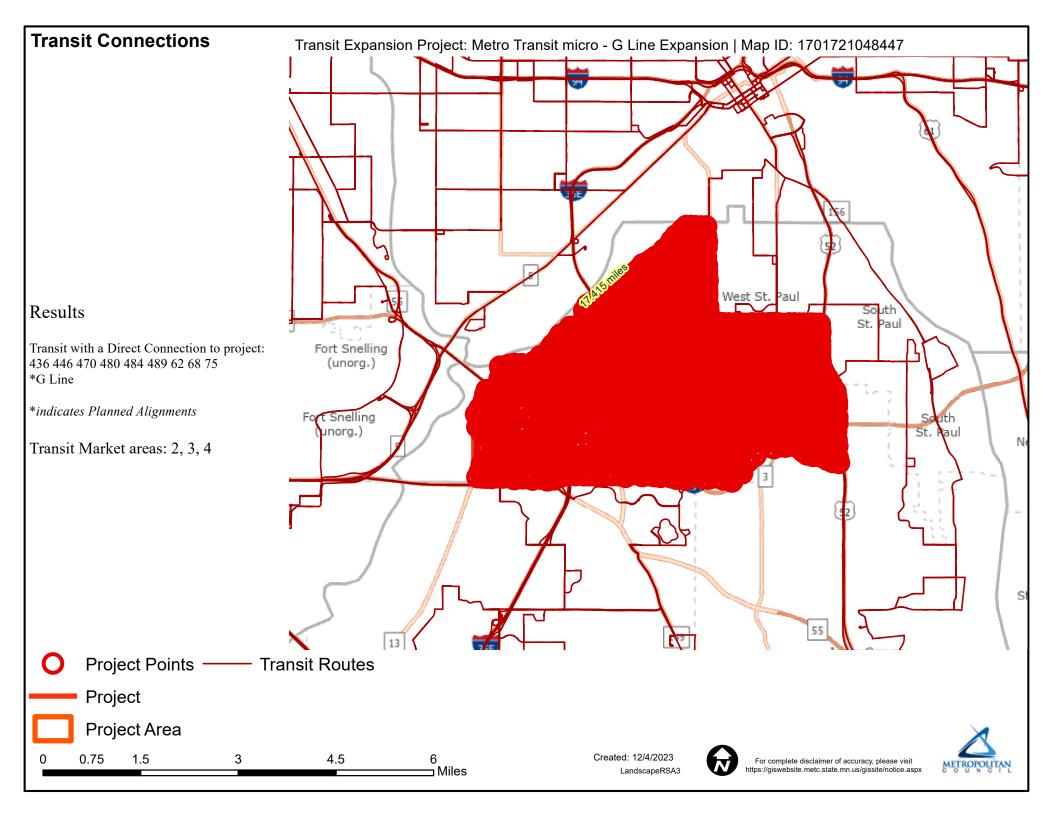
(Limit 1400 Characters; approximately 200 words)

Points Awarded in Previous Criteria

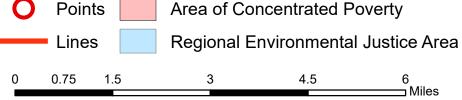
Cost Effectiveness \$0.00

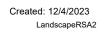
| File Name | Description | File Size |
|---|--|--------------|
| Letter of Commitment G Line.pdf | A letter of commitment to run this service if awarded funds. | 1.0 MB |
| Letter of Support -MH 122023.pdf | A letter of support for the project from the City of Mendota Heights. | 554 KB |
| Project Summary - G Line.pdf | A one-page project summary of the proposed Metro Transit micro project connecting to the METRO G Line. | |
| Regional Solicitation - G Line Draft Map.pdf | A draft map of the proposed service area for the Metro Transit micro Expansion centered around the METRO G Line. |) 57 KB |

Regional Economy Transit Expansion Project: Metro Transit micro - G Line Expansion | Map ID: 1701721048447 Results WITHIN ONE MI of project: Postsecondary Students: 0 West St. Paul Total Population: 104874 South Total Employment: 87885 St. Paul Mfg and Dist Employment: 27130 (unorg. St. Paul **Project Points Job Concentration Centers** Postsecondary Education Centers Manfacturing/Distribution Centers **Project** 0.75 1.5 4.5 Created: 12/4/2023 For complete disclaimer of accuracy, please visit ⊐ Miles http://giswebsite.metc.state.mn.us/gissitenew/notice.aspx LandscapeRSA5



Socio-Economic Conditions Transit Expansion Project: Metro Transit micro - G Line Expansion | Map ID: 1701721048447 Results Total of publicly subsidized rental housing units in census tracts within 1/2 mile: 2935 Project located in census tract(s) that are ABOVE the regional average 52 for population in poverty or population of color. West St. Paul 55 South St. Paul Fort Snelling (unorg.) Fort Snelling (unorg.) St. Paul 55 149 **Points** Area of Concentrated Poverty











560 Sixth Avenue North Minneapolis, MN 55411-4398

December 15, 2023

Elaine Koutsoukos TAB Coordinator 390 N. Robert St. St. Paul, MN 55101

RE: Regional Solicitation Applications

Dear Ms. Koutsoukos:

Metro Transit is submitting a Transit Expansion application for an expansion of Metro Transit micro into portions of the cities of West St. Paul, Sunfish Lake, Mendota Heights, Mendota, Lilydale, and Inver Grove Heights. Metro Transit micro is an on-demand public transit service that allows riders to book rides between points within a set boundary. Riders with similar origins or destinations are pooled together and brought to their destinations in an ADA accessible vehicle.

This expansion of Metro Transit micro would be a new, self-contained zone connecting to the southern portion of the METRO G Line BRT, currently planned to be constructed by the end of 2028. By connecting to and from this high-frequency all-day transitway, riders will have increased access to the greater network of public transit for the entire region.

This letter corresponds to general solicitation requirements outlined under the required attachments:

- Metro Transit will provide the required minimum 20% local match of operating cost through the Metro Transit General Operating Funds.
- The project includes Metro Transit commitment to provide the service.

We look forward to developing the project. Please contact me with any questions or clarifications.

Sincerely,

Lesley Kandaras

General Manager

CC: Adam Harrington, Director of Service Development

Jesley Kalaune



December 15, 2023

Elaine Koutsoukos TAB Coordinator Transportation Advisory Board 390 North Robert Street Saint Paul, MN 55101

RE: Regional Solicitation Applications

Dear Ms. Koutsoukos,

I was pleased to learn about Metro Transit's Regional Solicitation application for an expansion to their on-demand transit service, Metro Transit micro, to the City of Mendota Heights, I am writing today to express my strong support for this project.

Metro Transit micro is an on-demand transit service which pools together rides with similar origins or destinations. Instead of running on a fixed route and schedule, the vehicles are able to travel anywhere within a set boundary and pick up riders after being requested via an application.

There is a great need in our community for high quality, extensive transit coverage, and Metro Transit micro is an ideal solution. Households with limited access to a vehicle and populations that cannot or chose not to drive live dispersed throughout our area. With a service like Metro Transit micro, residents and visitors all over our city will have increased options for mobility and gain access to areas of the city previously only accessible by car. Importantly, this includes connections to the future METRO G Line, a future high frequency transitway being built in our community.

I am pleased to offer my full support for Metro Transit's regional solicitation application. Please do not hesitate to reach out with any questions.

Sincerely,

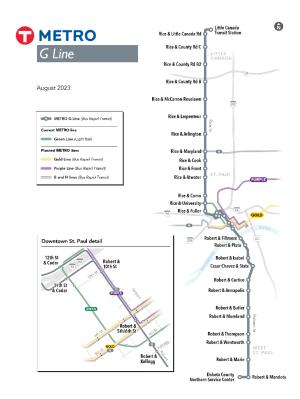
Stephanie B. Levine

Mayor

Metro Transit micro: G Line Expansion Project Summary

Metro Transit is requesting operating and capital funds for an expansion of the ondemand transit service, Metro Transit micro, connecting to the terminus of the southern portion of the METRO G Line at the Dakota County Northern Service Center. Running today as a pilot in North Minneapolis, Metro Transit micro allows riders to book rides between points within a set boundary using a smart phone application. Riders with similar origins and destinations are pooled together in an ADA accessible minibus and brought to their destinations.

An expansion of the service connecting to the G Line would serve portions of the cities of West St Paul, Mendota Heights, Mendota, Lilydale, and Inver Grove Heights. The service would connect to the southern portion of the METRO G Line, which will run frequent, all-day service along Robert St to downtown St Paul. This microtransit zone will allow access for



both the thousands of residents of the cities as well as transit riders visiting the area for jobs, health care, or other services. Microtransit will serve this area well because of its ability to overcome physical barriers, such as highways and major thoroughfares, as well as grant transit coverage to a large area.



An expansion of Metro Transit micro to these cities would provide a new service that benefits the entire region by increasing access to an area difficult to serve with fixed route transit, reducing congestion by providing alternatives to driving, and become an essential service for disadvantaged communities in and around the service area, particularly seniors and those with mobility challenges. The connection to the METRO G would allow this benefit to be enjoyed by all users connecting in and out of the city.

Project Budget

- Seven ADA-accessible microtransit vehicles: \$1,225,000
- Operating funds: \$3,900,000
- Project Total (minus fare revenue): \$4,983,166

