

Application

04786 - 2016 Multiuse Trails and Bicycle Facilities	
05238 - Johnson Parkway Trail (Grand Round)	
Regional Solicitation - Bicycle and Pedestrian Facilities	
Status:	Submitted
Submitted Date:	07/15/2016 2:11 PM

Primary Contact

Name:*		Luke		Hanson
	Salutation	First Name	Middle Name	Last Name
Title:	Capital and Tr	ansportation Pla	nning	
Department:	Public Works			
Email:	luke.hanson@ci.stpaul.mn.us			
Address:	City Hall Annex			
	25th 4th Street W			
	Suite 1500			
*	St. Paul	Minneso	ta	55102
	City	State/Provinc	ce	Postal Code/Zip
Phone:*	651-266-6146			
Fione.	Phone		Ext.	
Fax:				
What Grant Programs are you most interested in?	Regional Solic	itation - Bicycle	and Pedestr	ian Facilities

Organization Information

Name:

ST PAUL, CITY OF

Jurisdictional Agency (if different):

Organization Type:	City		
Organization Website:			
Address:	15 W KELLOGG BLVD		
	700 CITY HALL		
*	ST. PAUL	Minnesota	55102
	City	State/Province	Postal Code/Zip
County:	Ramsey		
Phone:*	651-266-8797		
		Ext.	
Fax:			
PeopleSoft Vendor Number	0000003222A33		

Project Information

Project Name	Johnson Parkway Trail (Grand Round)
Primary County where the Project is Located	Ramsey
Jurisdictional Agency (If Different than the Applicant):	Ramsey County

Brief Project Description (Limit 2,800 characters; approximately 400 words)

The proposed project will construct an off-street bicycle and pedestrian trail on the east side of Johnson Parkway between Burns Avenue and Phalen Boulevard. Johnson Parkway is classified as a collector roadway between Burns Avenue and 3rd Street East, and a B-minor arterial between 3rd Street East and Phalen Boulevard. The posted speed limit is 30 mph, and ADT between 2,550 and 17,325 vehicles/day was measured within the project limits. Johnson Parkway is identified as a Tier 1 alignment in the RBTN, and the proposed trail closes a critical gap in the regional trail network. As a component of the Saint Paul Grand Round, a 26-mile network of off-street trails that encircles the city, the trail will serve as a premier transportation and recreation resource, connecting all users of the parkway to Saint Paul's neighborhoods, employment centers, and recreational and cultural amenities.

The proposed off-street trail will provide people bicycling with physical separation from the roadway, decreasing conflict points with vehicular traffic while encouraging predictable riding behavior and a more comfortable riding environment. Where appropriate, geometric enhancements to intersections will significantly reduce modal conflict points with vehicular traffic. The trail will also eliminate a 1-mile gap in pedestrian facilities along Johnson Parkway, providing contiguous ADAcompliant pedestrian accessibility for the length of the project. This project includes constructing new lighting along Johnson Parkway, promoting increased visibility for all roadway and trail users.

At some locations, accommodating the construction of the trail requires narrowing Johnson Parkway. This will require impacts to curb and gutter and replacement and reconfiguration of some pavement markings. This will not include roadway

	reconstruction, and only includes modifications required to construct the trail or meet ADA requirements.
Include location, road name/functional class, type of improvement, etc.	
TIP Description Guidance (will be used in TIP if the project is selected for funding)	Construct new off-street bicycle and pedestrian trail
Project Length (Miles)	1.9

Project Funding

Are you applying for funds from another source(s) to implement this project?	Yes
If yes, please identify the source(s)	2016 Tiger VIII Grant
Federal Amount	\$5,500,000.00
Match Amount	\$1,549,115.00
Minimum of 20% of project total	
Project Total	\$7,049,115.00
Match Percentage	21.98%
Minimum of 20% Compute the match percentage by dividing the match amount by the project tota	1
Source of Match Funds	Local
A minimum of 20% of the total project cost must come from non-federal sources, sources	additional match funds over the 20% minimum can come from other federal
Preferred Program Year	
Select one:	2020
For TDM projects, select 2018 or 2019. For Roadway, Transit, or Trail/Pedestria	n projects, select 2020 or 2021.
Additional Program Years:	
Select all years that are feasible if funding in an earlier year becomes available.	
Project Information	
County, City, or Lead Agency	City of Saint Paul

County, City, of Lead Agency	City of Salin Faul
Zip Code where Majority of Work is Being Performed	55106
(Approximate) Begin Construction Date	04/01/2020
(Approximate) End Construction Date	12/01/2020
Name of Trail/Ped Facility:	Johnson Parkway Trail (Grand Round)
(i.e., CEDAR LAKE TRAIL)	

TERMINI:(Termini listed must be within 0.3 miles of any work)

From: (Intersection or Address)	Burns Avenue
To: (Intersection or Address)	Phalen Boulevard
DO NOT INCLUDE LEGAL DESCRIPTION; INCLUDE NAME OF ROADWAY IF MAJORITY OF FACILITY RUNS ADJACENT TO A SINGLE CORRIDOR	
Or At:	
Primary Types of Work	Bike/Ped path, ped ramps, lighting, landscaping, signage
Examples: GRADE, AGG BASE, BIT BASE, BIT SURF, SIDEWALK, SIGNALS, LIGHTING, GUARDRAIL, BIKE PATH, PED RAMPS, BRIDGE, PARK AND RIDE, ETC.	
BRIDGE/CULVERT PROJECTS (IF APPLICABLE)	
Old Bridge/Culvert No.:	
New Bridge/Culvert No.:	
Structure is Over/Under	

Specific Roadway Elements

(Bridge or culvert name):

CONSTRUCTION PROJECT ELEMENTS/COST ESTIMATES	Cost
Mobilization (approx. 5% of total cost)	\$292,677.00
Removals (approx. 5% of total cost)	\$459,799.00
Roadway (grading, borrow, etc.)	\$0.00
Roadway (aggregates and paving)	\$0.00
Subgrade Correction (muck)	\$0.00
Storm Sewer	\$280,875.00
Ponds	\$0.00
Concrete Items (curb & gutter, sidewalks, median barriers)	\$339,381.00
Traffic Control	\$165,666.00
Striping	\$84,000.00
Signing	\$11,550.00
Lighting	\$0.00
Turf - Erosion & Landscaping	\$521,091.00
Bridge	\$0.00
Retaining Walls	\$472,500.00
Noise Wall (do not include in cost effectiveness measure)	\$0.00
Traffic Signals	\$346,500.00
Wetland Mitigation	\$0.00

Other Natural and Cultural Resource Protection	\$0.00
RR Crossing	\$0.00
Roadway Contingencies	\$742,976.00
Other Roadway Elements	\$0.00
Totals	\$3,717,015.00

Specific Bicycle and Pedestrian Elements

CONSTRUCTION PROJECT ELEMENTS/COST ESTIMATES	Cost
Path/Trail Construction	\$683,270.00
Sidewalk Construction	\$0.00
On-Street Bicycle Facility Construction	\$0.00
Right-of-Way	\$0.00
Pedestrian Curb Ramps (ADA)	\$238,984.00
Crossing Aids (e.g., Audible Pedestrian Signals, HAWK)	\$0.00
Pedestrian-scale Lighting	\$1,029,000.00
Streetscaping	\$404,250.00
Wayfinding	\$309,750.00
Bicycle and Pedestrian Contingencies	\$666,846.00
Other Bicycle and Pedestrian Elements	\$0.00
Totals	\$3,332,100.00

Specific Transit and TDM Elements

CONSTRUCTION PROJECT ELEMENTS/COST ESTIMATES	Cost
Fixed Guideway Elements	\$0.00
Stations, Stops, and Terminals	\$0.00
Support Facilities	\$0.00
Transit Systems (e.g. communications, signals, controls, fare collection, etc.)	\$0.00
Vehicles	\$0.00
Contingencies	\$0.00
Right-of-Way	\$0.00
Other Transit and TDM Elements	\$0.00
Totals	\$0.00

Transit Operating Costs

Number of Platform hours	0
Cost Per Platform hour (full loaded Cost)	\$0.00
Substotal	\$0.00
Other Costs - Administration, Overhead, etc.	\$0.00

Totals

Total Cost	\$7,049,115.00
Construction Cost Total	\$7,049,115.00
Transit Operating Cost Total	\$0.00

Requirements - All Projects

All Projects

1. The project must be consistent with the goals and policies in these adopted regional plans: Thrive MSP 2040 (2014), the 2040 Transportation Policy Plan, the 2040 Regional Parks Policy Plan (2015), and the 2040 Water Resources Policy Plan (2015).

Check the box to indicate that the project meets this requirement. Yes

2. The project must be consistent with the 2040 Transportation Policy Plan. Reference the 2040 Transportation Plan objectives and strategies that relate to the project.

List the goals, objectives, strategies, and associated pages:

Pg 7.6 Consistent with the RBTN, attractive to wide range of users, supplements existing and planned investments, increases mode share, overcome system gaps, connects to larger regional trail network

(Limit 2500 characters; approximately 750 words)

3. The project or the transportation problem/need that the project addresses must be in a local planning or programming document. Reference the name of the appropriate comprehensive plan, regional/statewide plan, capital improvement program, corridor study document [studies on trunk highway must be approved by the Minnesota Department of Transportation and the Metropolitan Council], or other official plan or program of the applicant agency [includes Safe Routes to School Plans] that the project is included in and/or a transportation problem/need that the project addresses.

List the applicable documents and pages:

Saint Paul Comprehensive Plan, Transportation and Parks Chapters (2010). Saint Paul Bicycle Plan (2015). Ramsey County Countywide Bicycle & Pedestrian Plan (2016). Saint Paul Grand Round Master Plan (2000). Saint Paul Grand Round Design and Implementation Plan (2016). 4. The project must exclude costs for studies, preliminary engineering, design, or construction engineering. Right-of-way costs are only eligible as part of bicycle/pedestrian projects, transit stations/stops, transit terminals, park-and-ride facilities, or pool-and-ride lots. Noise barriers, drainage projects, fences, landscaping, etc., are not eligible for funding as a standalone project, but can be included as part of the larger submitted project, which is otherwise eligible.

Check the box to indicate that the project meets this requirement. Yes

5.Applicants that are not cities or counties in the seven-county metro area with populations over 5,000 must contact the MnDOT Metro State Aid Office prior to submitting their application to determine if a public agency sponsor is required.

Check the box to indicate that the project meets this requirement. Yes

6.Applicants must not submit an application for the same project in more than one funding sub-category.

Check the box to indicate that the project meets this requirement. Yes

7. The requested funding amount must be more than or equal to the minimum award and less than or equal to the maximum award. The cost of preparing a project for funding authorization can be substantial. For that reason, minimum federal amounts apply. Other federal funds may be combined with the requested funds for projects exceeding the maximum award, but the source(s) must be identified in the application. Funding amounts by application category are listed below.

Multiuse Trails and Bicycle Facilities: \$250,000 to \$5,500,000 Pedestrian Facilities (Sidewalks, Streetscaping, and ADA): \$250,000 to \$1,000,000 Safe Routes to School: \$150,000 to \$1,000,000

Check the box to indicate that the project meets this requirement. Yes

8. The project must comply with the Americans with Disabilities Act.

Check the box to indicate that the project meets this requirement. Yes

9. The project must be accessible and open to the general public.

Check the box to indicate that the project meets this requirement. Yes

10. The owner/operator of the facility must operate and maintain the project for the useful life of the improvement.

Check the box to indicate that the project meets this requirement. Yes

11. The project must represent a permanent improvement with independent utility. The term independent utility means the project provides benefits described in the application by itself and does not depend on any construction elements of the project being funded from other sources outside the regional solicitation, excluding the required non-federal match. Projects that include traffic management or transit operating funds as part of a construction project are exempt from this policy.

Check the box to indicate that the project meets this requirement. Yes

12. The project must not be a temporary construction project. A temporary construction project is defined as work that must be replaced within five years and is ineligible for funding. The project must also not be staged construction where the project will be replaced as part of future stages. Staged construction is eligible for funding as long as future stages build on, rather than replace, previous work.

Check the box to indicate that the project meets this requirement. Yes

13. The project applicant must send written notification regarding the proposed project to all affected state and local units of government prior to submitting the application.

Check the box to indicate that the project meets this requirement. Yes

Requirements - Bicycle and Pedestrian Facilities Projects

1.All projects must relate to surface transportation. As an example, for multiuse trail and bicycle facilities, surface transportation is defined as primarily serving a commuting purpose and/or that connect two destination points. A facility may serve both a transportation purpose and a recreational purpose; a facility that connects people to recreational destinations may be considered to have a transportation purpose.

Check the box to indicate that the project meets this requirement. Yes

Multiuse Trails on Active Railroad Right-of-Way:

2.All multiuse trail projects that are located within right-of-way occupied by an active railroad must attach an agreement with the railroad that this right-of-way will be used for trail purposes.

Check the box to indicate that the project meets this requirement.

Safe Routes to School projects only:

3.All projects must be located within a two-mile radius of the associated primary, middle, or high school site.

Check the box to indicate that the project meets this requirement.

4.All schools benefitting from the SRTS program must conduct after-implementation surveys. These include the student travel tally form and the parent survey available on the National Center for SRTS website. The school(s) must submit the after-evaluation data to the National Center for SRTS within a year of the project completion date. Additional guidance regarding evaluation can be found at the MnDOT SRTS website.

DDTN

Check the box to indicate that the applicant understands this requirement and will submit data to the National Center for SRTS within one year of project completion.

Requirements - Bicycle and Pedestrian Facilities Projects

REIN
Yes
5
1467246444783_RBTN Map.pdf

Existing Population Within One Mile (Integer Only)	63221
Existing Employment Within One Mile (Integer Only)	10043
Upload the "Population Summary" map	1468608103859_Population Map.pdf

Measure A: Project Location and Impact to Disadvantaged Populations

Select one:

Project located in Area of Concentrated Poverty with 50% or more of residents are people of color (ACP50):

Project located in Area of Concentrated Poverty:

Projects census tracts are above the regional average for population in poverty or population of color:

Project located in a census tract that is below the regional average for population in poverty or populations of color or includes children, people with disabilities, or the elderly: residents are people of color. The proposed offstreet trail will substantially improve the environment for bicycling and walking along Johnson Parkway, affording East Side residents greater transportation options and choice. With roughly 12% of Saint Paul residents lacking reliable access to a motor vehicle, developing an multi-use off-street trail along Johnson Parkway will support walking and bicycling as a safe and practical ways to access employment, schools, businesses, and recreational destinations. With measured ADT exceeding 17,000 vehicles/day, the existing bicycle lanes on Johnson Parkway may dissuade many users who are not comfortable bicycling in the roadway with heavy traffic. Providing an off-street trail that is physically separated from vehicular traffic will provide safe routes for non-drivers and users of all abilities, including children, older adults, and individuals with disabilities.

The project lies entirely within an area of concentrated poverty where 50% or more of

The development of the multi-use trail will also eliminate a nearly mile-long gap in pedestrian facilities along Johnson Parkway. One of the barriers preventing those with mobility issues from engaging in non-motorized transportation is a lack of assigned, safe space on or off the roadway. The project as proposed will eliminate that barrier. New ADA curb ramps and enhanced crossing treatments will encourage safe and predictable crossing movements at intersecting side streets, and will afford pedestrians that rely on assistive devices equal access to Johnson Parkway. Direct connections to regional transit routes on Burns Avenue (route 70), 3rd Street (route 63), and 7th Street (route 74) will enhance the effective mobility of residents who rely on biking, walking, and transit for transportation. The trail is also located within a half mile of the proposed Gateway Corridor/Gold

Response (Limit 2,800 characters; approximately 400 words)

Line stations at Etna Street and Earl Street. This project will also provide contiguous trail connections between two regional Parks, connect to existing regional trails on both ends, and provide improved non-motorized access to local destinations like the Hmong Village shopping center and nearby Parkway Montessori School. The proposed trail will improve transportation choice and access for low-income populations, people of color, children, people with disabilities, and the elderly, and will not result in negative impacts to any of these populations.

The response should address the benefits, impacts, and mitigation for the populations affected by the project.

U	nl	oad	Ma	n
	P	oau	I III	Ρ.

1467246732990_Socio Economic Map.pdf

Measure B: Affordable Housing			
	City/Township	Segment Length in Miles (Population)	
Saint Paul		1.9	
		2	
Total Pr	oject Length		
Total Project	t Length (Total Population)	1.9	

Affordable Housing Scoring - To Be Completed By Metropolitan Council Staff

City/Township	Segment Length (Miles)	Total Length (Miles)	Score		Segment Length/Total Length	Housing Score Multiplied by Segment percent	•
		0		0	0	C)

Affordable Housing Scoring - To Be Completed By Metropolitan Council Staff

Total Project Length (Miles)	1.9
Total Housing Score	0

Measure A: Gaps, Barriers and Continuity/Connections

Check all that apply:

Gap improvements can be on or off the RBTN and may include the following:

• Providing a missing link between existing or improved segments of a regional (i.e., RBTN) or local transportation network;

•Improving bikeability to better serve all ability and experience levels by:

• Providing a safer, more protected on-street facility;

•Improving crossings at busy intersections (signals, signage, pavement markings); OR

•Improving a bike route or providing a trail parallel to a highway or arterial roadway along a lower-volume neighborhood collector or local street. Barrier crossing improvements (on or off the RBTN) can include crossings (over or under) of rivers or streams, railroad corridors, freeways, or multi-lane highways, or enhanced routes to circumvent the barrier by channeling bicyclists to existing safe crossings or grade separations. (For new barrier crossing projects, data about the nearest parallel crossing (as described above) must be included in the application to be considered for the full allotment of points under this criterion).

Closes a transportation network gap and/or provides a facility that crosses or circumvents a physical barrier Yes

Improves continuity and/or connections between jurisdictions (on or off the RBTN) (e.g., extending a specific bikeway facility treatment across jurisdictions to improve consistency and inherent bikeability)

Improves Continuity and/or Connections Between Jurisdictions Yes

The proposed trail part is an important missing link in the regional trail system that will provide muchimproved bicycle and pedestrian access across physical barriers on Saint Paul's East Side.

Interstate 94 represents a major physical barrier to north-south bicycle and pedestrian travel in the area. The proposed trail will take advantage of the existing grade separation of Johnson Parkway under Interstate 94 to provide new off-street trail access across this barrier. To the west, the next parallel crossing across Interstate 94 is located 0.3 miles away at Earl Street, which currently lacks any existing bicycle facilities. To the east, the next parallel crossing for bicycle and pedestrian traffic is 0.6 miles away at the pedestrian bridge located just west of Hazelwood Street. This crossing lacks connecting bicycle facilities, is non-ADA compliant and only accessible by stairs, and the area's disjointed street grid and U.S. 61 requires circuitous and inefficient connections for people bicycling or walking.

The railroad corridor south of Phalen Boulevard presents another significant barrier to north-south bicycle and pedestrian access. The proposed trail will create new off-street bicycle access under the railroad corridor at the existing bridge located between Case Avenue and Ames Avenue. The next closest parallel crossing is located on Atlantic Street 0.1 miles to the west, though this location lacks bicycle facilities and does not provide an opportunity to travel north of Phalen Boulevard. To the east, the next crossing opportunity is located 1 mile away at Ames Avenue, which also lacks bicycle facilities and provides poor connectivity to the existing and planned bicycle network.

Response (Limit 2,800 characters; approximately 400 words)

RBTN. Johnson Parkway is identified as a Tier 1 alignment, and provides direct connectivity to existing Tier 1 corridors, such as the trail within Indian Mounds Regional Park that connects to the Sam Morgan Regional trail, the Margaret Street Bicycle Boulevard in the middle of the project limits, and the Bruce Vento Regional Trail to the north. Providing direct connections to these existing Tier 1 bikeways will greatly enhance bicycle access for East Side residents looking to travel to the East Metro's largest employment centers, recreational destinations, and to points outside of the city.Connecting to the Bruce Vento Regional Trail allows for contiguous trail access between jurisdictions, connecting to Maplewood and points further north. This project directly links Indian Mounds Regional Park and Phalen Regional Park, and will serve as the eastern segment of the Saint Paul Grand Round.

Measure B: Project Improvements

Response (Limit 2,800 characters; approximately 400 words)

Between 2011 and 2015, there were five documented crashes involving bicycles and pedestrians along Johnson Parkway within the project area. Three of these crashes involved motor vehicles failing to yield right-of way to pedestrians while making a left turn. One passenger car-bicycle crash resulted from driver inattention/distraction, and the remaining passenger car-bicycle crash lacked an apparent contributing factor. Two of these crashes were after sunset or in dark conditions. The proposed project seeks to improve these safety deficiencies by providing a trail facility physically separated from the roadway that reduces modal conflict points, and by providing improved lighting for increased visibility at dusk/night. Improved crossing treatments at intersections will increase visibility for all non-motorized users, and geometric modifications to intersections where appropriate will significantly reduce conflict points between non-motorized and vehicular traffic.

The proposed trail will expand and enhance the existing bicycle and pedestrian network, correcting existing safety deficiencies while reducing modal conflict points within the project area. Johnson Parkway (2,500-17,000 ADT) currently maintains northbound and southbound in-street bicycle lanes within the project area. The proposed off-street trail will provide people bicycling with physical separation from the roadway, decreasing conflict points with vehicular traffic while encouraging predictable riding behavior and a more comfortable riding environment. Providing on- an off-street shared-use trail will provide safe routes for nondrivers and users of all abilities, including children, older adults, and individuals with disabilities.

Johnson Parkway lacks sidewalk facilities for approximately 1-mile within the project limits, requiring people to either walk in the street, or walk in the grassy boulevard between the adjacent

frontage roads where sidewalk is absent. The proposed off-street trail will eliminate this gap in pedestrian facilities, ensuring contiguous pedestrian accessibility for the full project length. Narrowing Johnson Parkway at some locations will improve pedestrian safety by decreasing the crossing distance across the roadway, and geometric intersection enhancements at appropriate locations will significantly reduce modal conflict points with vehicular traffic. Uniform street lighting improves night visibility and safety, and the lantern lighting will increase the visibility for all nonmotorized users. The off-street trail will also construct ADA-compliant curb ramps and designated crosswalks, improving accessibility for pedestrians who rely on assistive devices, and increasing visibility for all users of the trail.

Measure A: Multimodal Elements

The proposed multi-use trail along Johnson Parkway will provide direct connections to bus routes 63, 70, and 74. The project is also within a half mile of the proposed Gateway Corridor/Gold Line stations at Etna Street and Earl Street, and overlaps with some alignments of the future Rush Line transit corridor.

Johnson Parkway lacks sidewalk facilities for approximately a mile within the project limits, requiring people to either walk in the street, or walk in the grassy boulevard between the adjacent frontage roads to access transit by foot. The proposed bicycle and pedestrian trail will greatly enhance pedestrian access to transit and improve safety deficiencies, filling a mile-long gap in pedestrian facilities and ensuring ADA-compliant access to the existing bus stops along Johnson Parkway. Enhanced crossing treatments at intersecting streets will provide ADA-compliant pedestrian curb ramps and designated crosswalks, facilitating more visible and predictable crossings of intersecting streets. At some locations, enhancements to intersection geometry will significantly reduce conflict points with vehicular traffic. The proposed off-street trail will allow for physical separation from vehicular traffic, supporting the efficient and safe integration of bicycle, pedestrian, and vehicular traffic on Johnson Parkway.

Transit Projects Not Requiring Construction

If the applicant is completing a transit or TDM application that is operations only, check the box and do not complete the remainder of the form. These projects will receive full points for the Risk Assessment.

Park-and-Ride and other transit construction projects require completion of the Risk Assessment below.

Check Here if Your Transit Project Does Not Require Construction

Response (Limit 1,400 characters; approximately 200 words)

Measure A: Risk Assessment

1)Project Scope (5 Percent of Points)		
Meetings or contacts with stakeholders have occurred	Yes	
100%		
Stakeholders have been identified		
40%		
Stakeholders have not been identified or contacted		
0%		
2)Layout or Preliminary Plan (5 Percent of Points)		
Layout or Preliminary Plan completed	Yes	
100%		
Layout or Preliminary Plan started		
50%		
Layout or Preliminary Plan has not been started		
0%		
Anticipated date or date of completion		
3)Environmental Documentation (5 Percent of Points)		
EIS		
EA		
PM	Yes	
Document Status:		
Document approved (include copy of signed cover sheet)	100%	
Document submitted to State Aid for review	75%	date submitted
Document in progress; environmental impacts identified; review request letters sent		
50%		
Document not started	Yes	
0%		
Anticipated date or date of completion/approval	06/01/2019	
4)Review of Section 106 Historic Resources (10 Percent of	Points)	
No known historic properties eligible for or listed in the National Register of Historic Places are located in the project area, and project is not located on an identified historic bridge		
Historic/archeological review under way; determination of no historic properties affected or no adverse effect anticipated	Yes	

80%

Historic/archaeological review under way; determination of adverse effect anticipated

40%

Unsure if there are any historic/archaeological resources in the project area

0%

Anticipated date or date of completion of historic/archeological review:

Project is located on an identified historic bridge

5)Review of Section 4f/6f Resources (10 Percent of Points)

4(f) Does the project impacts any public parks, public wildlife refuges, public golf courses, wild & scenic rivers or public private historic properties?6(f) Does the project impact any public parks, public wildlife refuges, public golf courses, wild & scenic rivers or historic property that was purchased or improved with federal funds?

Yes

No Section 4f/6f resources located in the project area

100%

No impact to 4f property. The project is an independent bikeway/walkway project covered by the bikeway/walkway Negative Declaration statement; letter of support received

100%

Section 4f resources present within the project area, but no known adverse effects

80%

Project impacts to Section 4f/6f resources likely coordination/documentation has begun

50%

Project impacts to Section 4f/6f resources likely coordination/documentation has not begun

30%

Unsure if there are any impacts to Section 4f/6f resources in the project area

0%

6)Right-of-Way (15 Percent of Points)

Right-of-way, permanent or temporary easements not required Yes

100%

Right-of-way, permanent or temporary easements has/have been acquired

100%

Right-of-way, permanent or temporary easements required, offers made

75%

Right-of-way, permanent or temporary easements required, appraisals made	
50%	
Right-of-way, permanent or temporary easements required, parcels identified	
25%	
Right-of-way, permanent or temporary easements required, parcels not identified	
0%	
Right-of-way, permanent or temporary easements identification has not been completed	
0%	
Anticipated date or date of acquisition	
7)Railroad Involvement (25 Percent of Points)	
No railroad involvement on project	Yes
100%	
Railroad Right-of-Way Agreement is executed (include signature page)	100%
Railroad Right-of-Way Agreement required; Agreement has been initiated	
60%	
Railroad Right-of-Way Agreement required; negotiations have begun	
40%	
Railroad Right-of-Way Agreement required; negotiations not begun	
0%	
Anticipated date or date of executed Agreement	
8)Interchange Approval (15 Percent of Points)*	
*Please contact Karen Scheffing at MnDOT (Karen.Scheffing@state.n to determine if your project needs to go through the Metropolitan Cour Interchange Request Committee.	
Project does not involve construction of a new/expanded interchange or new interchange ramps	Yes
100%	
Interchange project has been approved by the Metropolitan Council/MnDOT Highway Interchange Request Committee	
100%	
Interchange project has not been approved by the Metropolitan Council/MnDOT Highway Interchange Request Committee	
0%	

9)Construction Documents/Plan (10 Percent of Points)

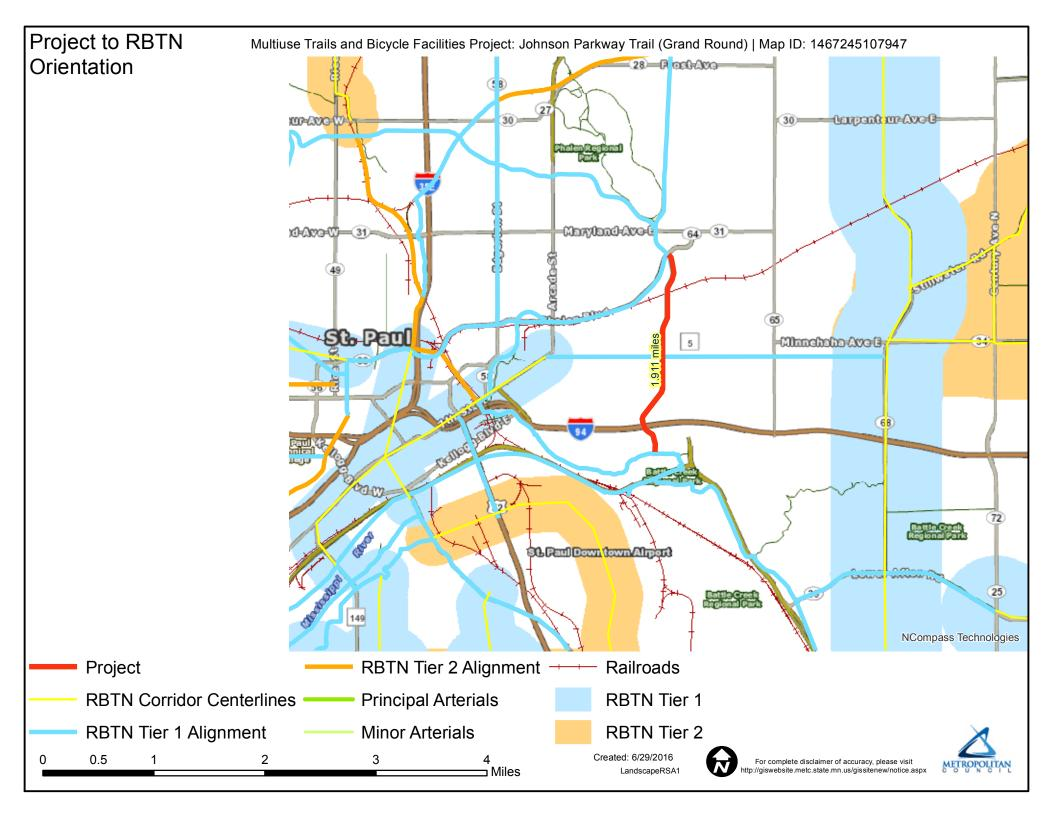
Construction plans completed/approved (include signed title sheet)	
100%	
Construction plans submitted to State Aid for review	
75%	
Construction plans in progress; at least 30% completion	Yes
50%	
Construction plans have not been started	
0%	
Anticipated date or date of completion	08/01/2019
10)Letting	
Anticipated Letting Date	11/01/2019

Measure A: Cost Effectiveness

Total Project Cost (entered in Project Cost Form):	\$7,049,115.00
Enter Amount of the Noise Walls:	\$0.00
Total Project Cost subtract the amount of the noise walls:	\$7,049,115.00
Points Awarded in Previous Criteria	
Cost Effectiveness	\$0.00

Other Attachments

File Name	Description	File Size
4f negative Declaration_signed.pdf	4f Negative Declaration	227 KB
Grand Round Implementation Plan_Johnson Parkway.pdf	Grand Round Implementation Plan: Johnson Parkway	7.9 MB
Ramsey County Letter of Support.pdf	Ramsey County Letter of Support	91 KB
RES 16-1053 SignatureCopy12-Jul- 2016-03-18-08.pdf	Saint Paul City Council Resolution	118 KB



Population Summary

Results

Within ONE Mile of project: Total Population: 63221 Total Employment: 10043

Project

0.5

0

2010 TAZ

1

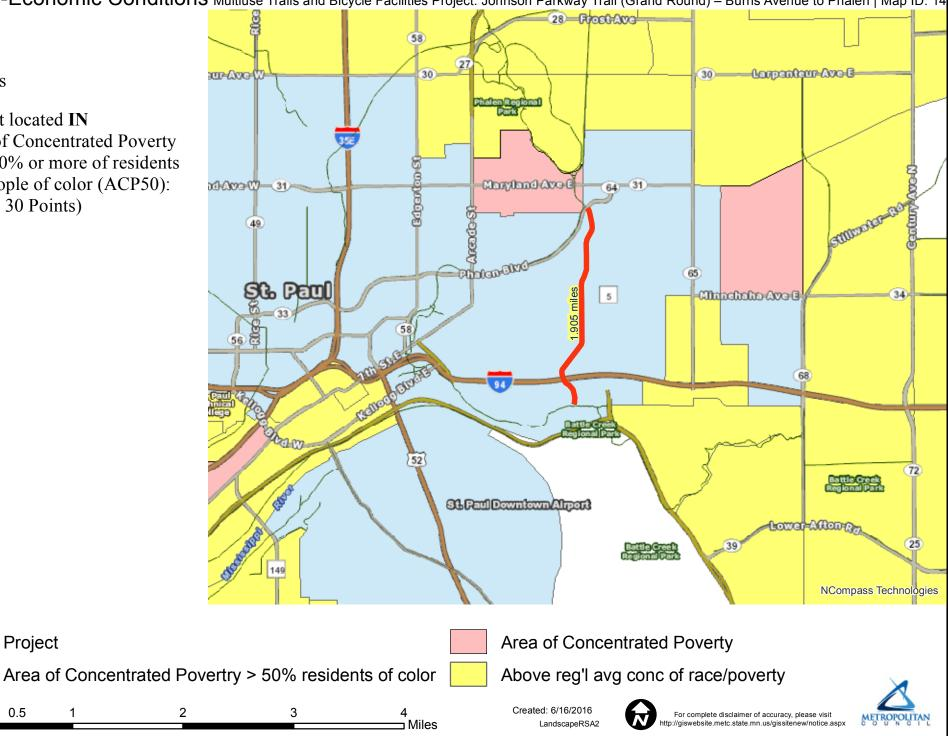
1888 1216 112	1887 290 274	1886 798 138	1838 2331 690 1836 1761 236	1837 1070 66	1834 746 131	1835 847 21	1830 993 60	1829 575 88	1825 1173 709	1824 1850 428	1822 2225 214 1823 2254
1954 3004 663	1955 1376 128	1958 2482 567	1959 3970 250	1960 2560	Phalen Reg. Park 1968	1969 815 13	1970 2057 115	1971 1759 290	1	983 959	294
1953 4129 198	1956 867 558	1957 2 846	1961 3737 371	618	1952 303		1973 1368 57	1972 2895 41		52 Ivy Ave E	1985 2727 395
1947 2254 359	1946 2709	1945 1307	1962 4225 581	1963 1975 1080 1964	1966 2707 463 1965	1967 2512 11	1 4	974 555 01 1982		1984 2679 363	1986
1940 1502 611	st. P	332 1944 1	1696 1599 1996	679 233	1061 347 1994 35 87 1976	1975 1755 149	5 19 17 12			1987 3523 139	1104 152
1941 2584 1847 1942 1599 638	1943 484 3591 2018 20 2018 45 0 285 2349	1820 3 85 6 2001 2	998 1863 53 303 23 000 1999 04 0 37 3761 005	660 1993 1715 1010	2450 18 1991 2482 124	1977 1924 119 1978 2066 272	26 46	80 41 8 1979 1577 371	1990 2965 449	1989 2608 525	1988 546 15671
-2033 3170 1101	2027	918 8 1089 6 2008 522 4444	19 66 2006 538 303 2085 084 0	199 118 177	37	2099 1348 392	Burn Ave mie Creek nional Park	2100 1687 249 2106	2101 1148 702	2102 1996 234	2103 1066 217
202 206 5872 2024 866	763 242 253 2023 1037 21	22 0 2083 2 32 340 2089 20			2098 ul 738 ul	n	2107 0 200	485 8	Battle Crook Po	2105 2722 164	Battie Greek Regi 2104 ark 439 314
1765	2082 2		2093 2589 3121 313 142	ł	1276-rt			ttle Creek tional Park	2108 0 0	2109 2938 386	2110 2221 211 226 464 Metropolita

Socio-Economic Conditions Multiuse Trails and Bicycle Facilities Project: Johnson Parkway Trail (Grand Round) – Burns Avenue to Phalen | Map ID: 146611

Results

Project located IN Area of Concentrated Poverty with 50% or more of residents are people of color (ACP50): (0 to 30 Points)

0.5





CITY OF SAINT PAUL Mayor Christopher B. Coleman

400 City Hall Annex 25 West Fourth Street Saint Paul, Minnesota 55102 www.ci.stpaul.mn.us/depts/parks Telephone: 651-266-6400 Facsimile: 651-292-7405 TTY: 651-266-6378

July 8, 2016

Ms. Elaine Koutsoukos TAB Coordinator Metropolitan Council 390 Robert St. North St. Paul, MN 55101-1805

Subject: 4F Negative Declaration Regional Solicitation Grant Applications: Johnson Parkway Trail Bruce Vento Bridge/Trail Connection. Fish Hatchery Trail Reconstruction

Dear Ms. Koutoukas:

I have reviewed the three projects listed above submitted for the 2016 Regional Grant Solicitation. In all of the listed projects, the proposed work will have no adverse effects on any City of Saint Paul park property.

It is my strong belief that these projects will be an enhancement to the parklands they occupy.

Sincerely. Mike Hahm, Director Saint Paul Parks and Recreation.





AA-ADA-EEO Employer

MAP 23 - JOHNSON PARKWAY PHALEN BOULEVARD TO EAST 7TH STREET

EXISTING CONDITIONS

Johnson Parkway from North Prosperity Avenue / Phalen Boulevard to East 7th Street is characterized as a hybrid of a designed corridor through the business district and a naturalistic corridor in the remaining area. The roadway is flanked on both sides by sidewalks; a wider sidewalk exists on the west side of the roadway. The parkway width through this areas varies; most of the parkway is planted with grass and trees. No on-street parking is allowed through this area. The existing street lighting has been updated to reflect the typical Saint Paul Lantern style lighting.

Johnson Parkway from North Prosperity Avenue / Phalen Boulevard to East 7th Street is an existing 38 foot wide roadway within a 180 foot parkway. The roadway is a two lane roadway with bike lanes striped on both sides. The parkway or right-of-way narrows to 60 feet wide from the Railroad Bridge to East 7th Street; the roadway in this area is 44 feet wide and is striped for two travel lanes, a center turn lane and bike lanes.

PROPOSED IMPROVEMENTS

Roadway & Corridor Improvements

To be consistent with the Grand Round it is recommended that when improvements are completed along Johnson Parkway is to reconstruct the two travel lanes to 26 feet wide and provide center turn lanes at East Ames Avenue and at East 7th Street.

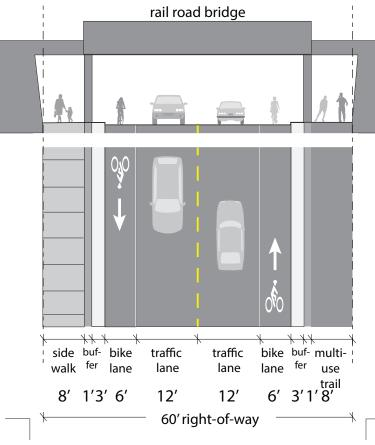
Wayfinding Improvements

Corridor reinforcement, branding, and operational signs will be placed along Johnson Parkway.

Trail & Sidewalk Improvements

Improvements along the east side of Johnson Parkway from North Prosperity Avenue / Phalen Boulevard to the Railroad Bridge include reconstructing the existing sidewalk to a 10 foot wide bike trail and a 5 foot wide sidewalk; this can be completed independently of any roadway reconstruction. Boulevard areas north of the railroad bridge will be ample sized to accommodate grass and tree plantings.

Improvements from the Railroad Bridge to East 7th Street include converting the sidewalk to a multi-use trail until the roadway is reconstructed. When the roadway is reconstructed bike trail and sidewalk improvements will include converting the multi-use trail to an off-road bike trail and sidewalk with smaller buffers between each facility. The crosswalk at Johnson Parkway and East Ames Avenue and the entrance to Hmong Village Shopping Center will



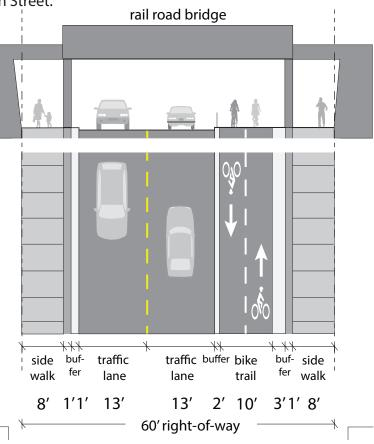
JOHNSON PARKWAY FIGURE 23.1 RAILROAD BRIDGE -

MUTLI-USE TRAIL IMPROVEMENTS

remain. Additional study of this intersection maybe required due to the high use into and out of the Hmong Village Shopping Center.

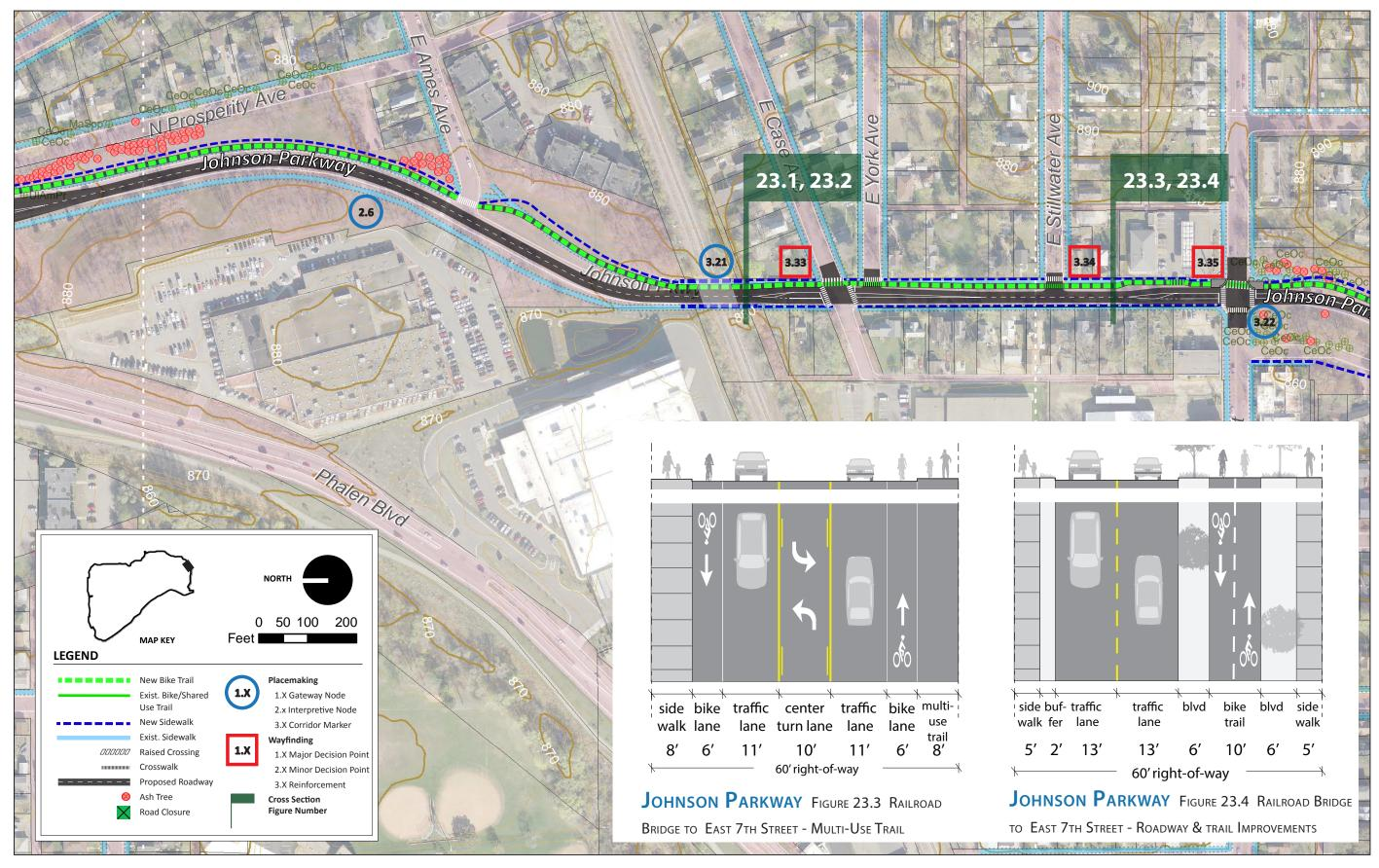
Parkway Amenities and Public Art Improvements

An interpretive node (P.2.6) that might include picnic amenities, bike racks, and public art could be placed on the west side of Johnson Parkway. This will provide both Grand Round and Hmong Village Shopping Center users a place to stop and shop and enjoy refreshments in a park setting. An opportunity for public art (P.3.21) also exists below the railroad bridge. A corridor marker (P.3.22) is programed for the southwest corner of Johnson Parkway and East 7th Street.



JOHNSON PARKWAY FIGURE 23.2 RAILROAD BRIDGE -

ROADWAY & TRAIL IMPROVEMENTS



MAP 23 - JOHNSON PARKWAY PHALEN BOULEVARD TO EAST 7TH STREET

GRAND ROUND DESIGN & IMPLEMENTATION PLAN | APRIL 2016

107

5

MAP 24 - JOHNSON PARKWAY EAST 7TH STREET TO MARGARET STREET

EXISTING CONDITIONS

Johnson Parkway from East 7th Street to East Margaret Street is characterized as a hybrid of a naturalistic corridor within the medians and formal corridor within the boulevard along the frontage roads. A sidewalks does exist along the east side of Johnson Parkway from East 7th Street to Bush Avenue; they do not exist along the rest of the corridor. The roadway is typically flanked on both sides by wide medians and frontage roads, with the exception from East 7th Street to Bush Avenue where the frontage road only exists on the west side. No on-street parking is along the mainline of Johnson Parkway; parking is allowed along the frontage roads. The existing street lighting has not been updated to reflect the typical Saint Paul Lantern style lighting.

Johnson Parkway, mainline, from East 7th Street to East Margaret Street is an existing 38 foot wide roadway within a 180 foot parkway. The roadway is a two lane roadway with bike lanes striped on both sides.

PROPOSED IMPROVEMENTS

Roadway & Corridor Improvements

To be consistent with the Grand Round when road reconstruction of Johnson Parkway is planned, it is recommended to reconstruct the two travel lanes to 26 feet wide.

Wayfinding Improvements

Corridor reinforcement, branding, and operational signs will be placed along Johnson Parkway. Directional signage is programmed for Johnson Parkway and East Margaret Street for destinations along East Margaret Street Bike Boulevard.

Trail & Sidewalk Improvements

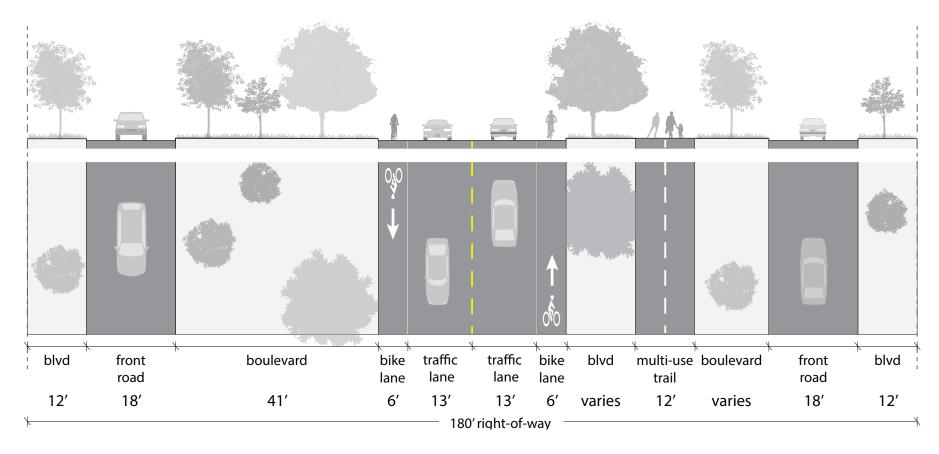
Improvements along Johnson Parkway can be completed in different stages and they are:

Trail Improvements will provide a 12 foot wide multi-use trail along the east side of Johnson Parkway from East 7th Street to East Margaret Street. Roadway closures for the safety of pedestrians and bicyclists are recommended for East Ross Avenue, East Bush Avenue, East Reaney Avenue, and East Margaret Street. However, it is recommended that a study of any road closure be completed prior to final design of the trail improvements.

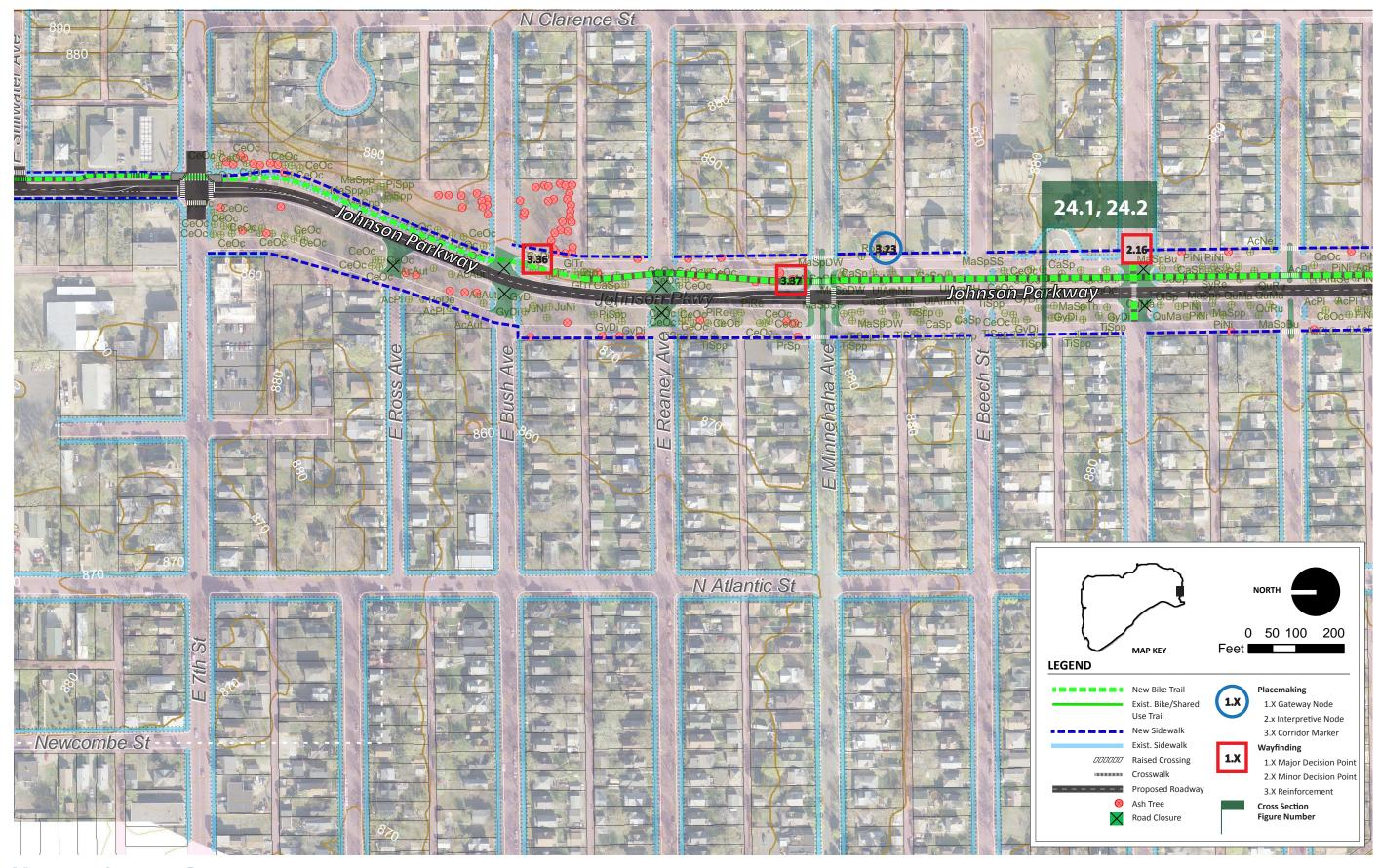
5 foot wide sidewalks can be added along the outer side of the frontage roads, more than likely completed at the time of roadway reconstruction. At the time of adding sidewalks the multi-use trail should be converted to a bike only trail.

Parkway Amenities and Public Art Improvements

A corridor marker (P.3.23) is programed for the southeast corner of Johnson Parkway and East Minnehaha Avenue.



JOHNSON PARKWAY FIGURE 24.1 EAST 7TH STREET TO WAKEFEILD AVENUE - TRAIL IMPROVEMENTS



MAP 24 - JOHNSON PARKWAY EAST 7TH STREET TO MARGARET STREET

GRAND ROUND DESIGN & IMPLEMENTATION PLAN | APRIL 2016

109

MAP 25 - JOHNSON PARKWAY MARGARET STREET TO EUCLID STREET

EXISTING CONDITIONS

Johnson Parkway from East Margaret Street to East Euclid Street is characterized as a hybrid of a naturalistic corridor within the medians and formal corridor within the boulevard along the frontage roads. Sidewalks do not exist along the corridor. The roadway is flanked on both sides by wide medians and frontage roads. No on-street parking is along the mainline of Johnson Parkway; parking is allowed along the frontage roads. The existing street lighting has not been updated to reflect the typical Saint Paul Lantern style lighting.

Johnson Parkway, mainline, from East Margaret Street to East Euclid Street is an existing 38 foot wide roadway within a 180 foot parkway. The roadway is a two lane roadway with bike lanes striped on both sides.

PROPOSED IMPROVEMENTS

Roadway & Corridor Improvements

To be consistent with the Grand Round when road reconstruction of Johnson Parkway is planned, it is recommended to reconstruct the two travel lanes to 26 feet wide.

Wayfinding Improvements

Corridor reinforcement, branding, and operational signs will be placed along Johnson Parkway.

Trail & Sidewalk Improvements

Improvements along Johnson Parkway can be completed in different stages and they are:

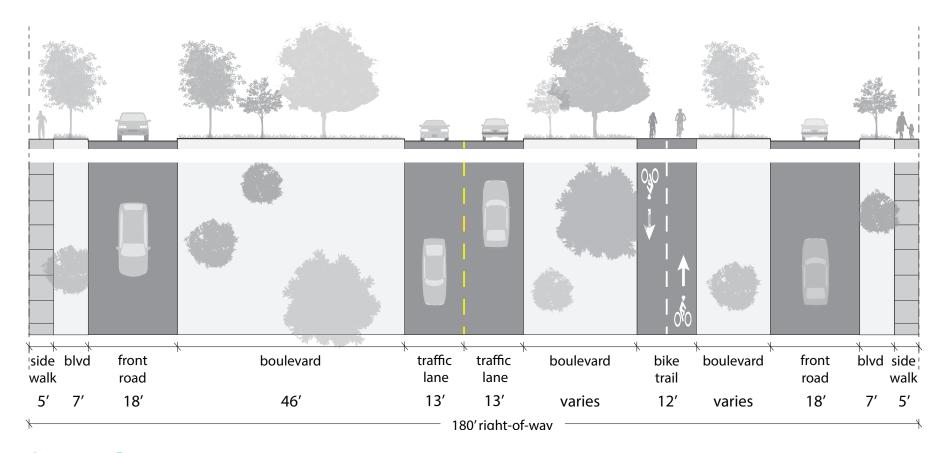
Trail Improvements will provide a 12 foot wide multi-use trail along the east side of Johnson Parkway from East Margaret Street to East Euclid Street. Roadway closures for the safety of pedestrians and bicyclists are recommended for East 5th Street, East Fremont

Avenue, East Conway Street. However, it is recommended that a study of any road closure be completed prior to final design of the trail improvements.

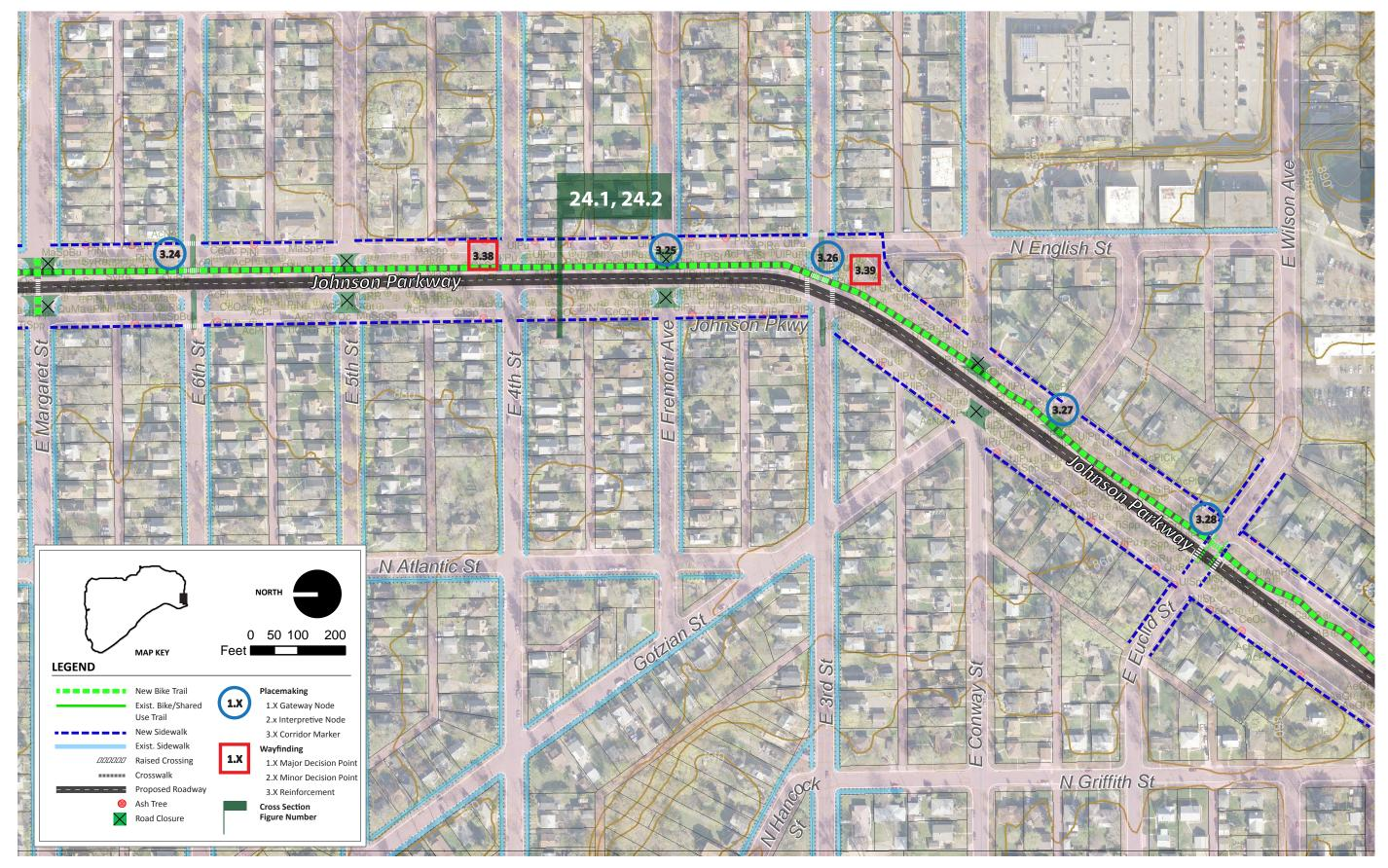
5 foot wide sidewalks will be added along the outer side of the frontage roads. The use of the multi-use trail should be analyzed at the time of adding sidewalk to consider converting the multi-use trail to a bike only trail.

Parkway Amenities and Public Art Improvements

A corridor marker is programed for the northeast corner of Johnson Parkway and East 6th Street, the southeast corner of Johnson Parkway and East 3rd Street, and the northeast corner of Johnson Parkway and East Wilson Avenue. The intersections of Johnson Parkway and East 6th Street and East Fremont Avenue and also at Euclid Street provide opportunities for public art; these are the intersections that are also recommended to be closed thereby allowing additional parkland for the public art.



JOHNSON PARKWAY FIGURE 24.2 EAST 7TH STREET TO WAKEFEILD AVENUE - ROAD IMPROVEMENTS



MAP 25 - JOHNSON PARKWAY MARGARET STREET TO EUCLID STREET

GRAND ROUND DESIGN & IMPLEMENTATION PLAN | APRIL 2016

111

5

MAP 26 - JOHNSON PARKWAY EUCLID STREET TO BURNS STREET

EXISTING CONDITIONS

Johnson Parkway from East Euclid Street to East Burns Street is characterized as a hybrid of a naturalistic corridor within the medians and formal corridor within the boulevard along the frontage roads. Sidewalks only exist on both sides of Johnson Parkway, below the 194 Bridge, between Wakefield Avenue and Hudson Road. Johnson Parkway on both sides of the 194 Bridge is flanked on both sides by wide medians and frontage roads. No onstreet parking is along the mainline of Johnson Parkway; parking is allowed along the frontage roads. The existing street lighting has not been updated to reflect the typical Saint Paul Lantern style lighting.

Johnson Parkway, mainline, from East Euclid Street to East Burns Street is an existing 38 foot wide roadway within a 180 foot parkway. The roadway is a two lane roadway with bike lanes striped on both sides.

PROPOSED IMPROVEMENTS

Roadway & Corridor Improvements

To be consistent with the Grand Round when road reconstruction of Johnson Parkway is planned, it is recommended to reconstruct the two travel lanes to 26 feet wide.

Wayfinding Improvements

Corridor reinforcement, branding, and operational signs will be placed along Johnson Parkway.

Trail & Sidewalk Improvements

Improvements along Johnson Parkway can be completed in different stages and they are:

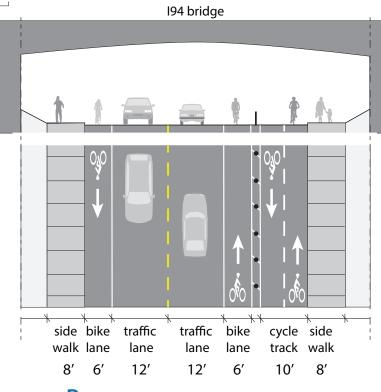
Trail Improvements will provide a 12 foot wide multi-use trail along the east side of Johnson Parkway from East Euclid Street to

East Burns Street. Roadway closure for the safety of pedestrians and bicyclists is recommended for Wakefield Avenue. However, it is recommended that a study of any road closure be completed prior to final design of the trail improvements. A 10 foot wide cycle track is proposed below the 194 Bridge to provide separation for pedestrians and bicyclists.

5 foot wide sidewalks can be added along the outer side of the frontage roads, to be completed at the time of roadway reconstruction. At the time of adding sidewalks the multi-use trail should be converted to a bike only trail.

Parkway Amenities and Public Art Improvements

The areas below the I-94 Bridge provides an opportunity for public art (P.3.29). A Gateway Node (P.1.10) that will serve as a welcome to Indian Mounds Regional Park is programed for the south side of Johnson Parkway and East Burns Street. There is an existing Kiosk located within this area, coordination as to the repositioning of this kiosk will need to occur. The completed Gateway Node will include a plaza with kiosk that will have interpretive and map panels, seating, bike repair station, potential drinking fountain, waste receptacles, and public art and a corridor marker. The corridor marker will be placed on the northwest corner of Johnson Parkway and East Burns Street. This node can be constructed independently of any other work.



JOHNSON PARKWAY

FIGURE 26.1 I-94 BRIDGE - TRAIL IMPROVEMENTS

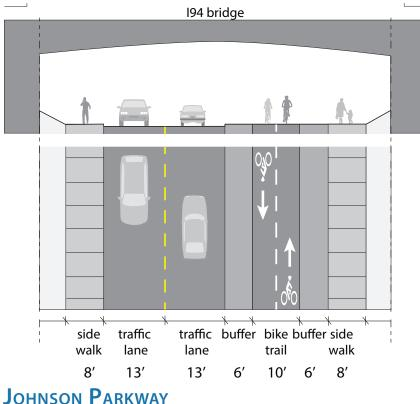
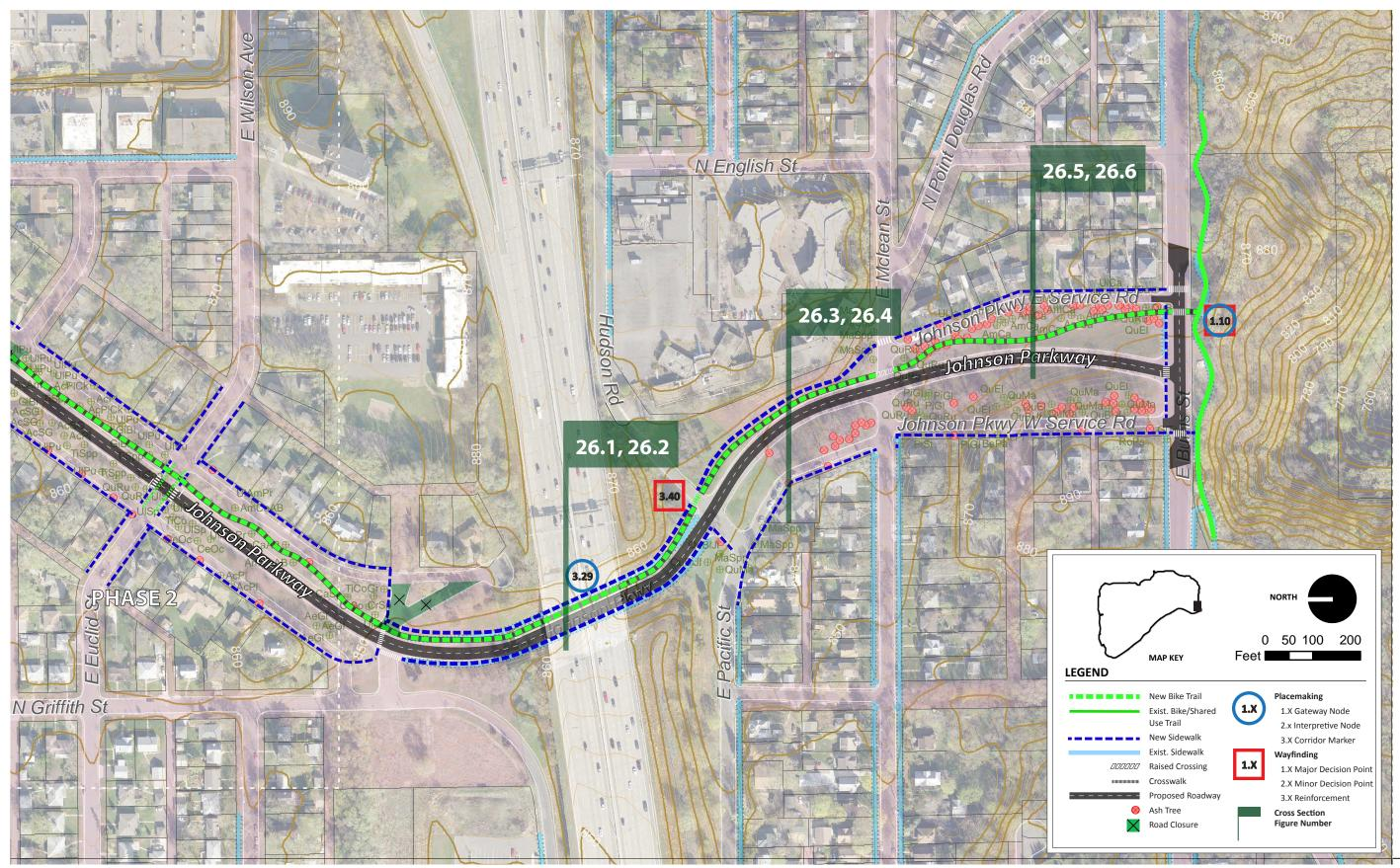


FIGURE 26.2 I-94 BRIDGE - ROADWAY IMPROVEMENTS



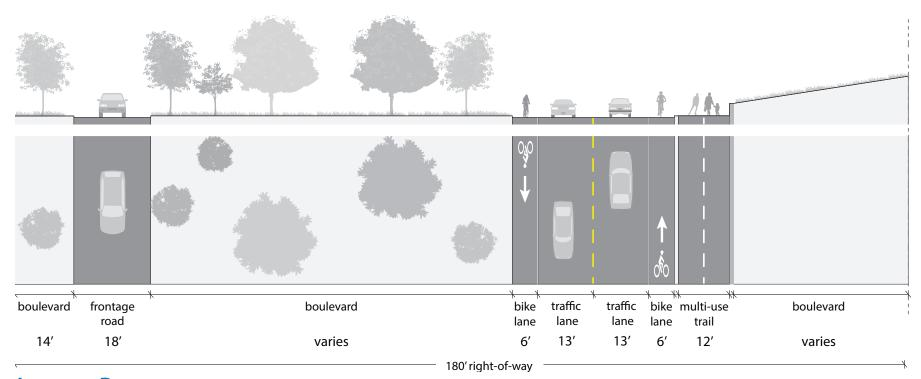
MAP 26 - JOHNSON PARKWAY EUCLID STREET TO BURNS STREET

GRAND ROUND DESIGN & IMPLEMENTATION PLAN | APRIL 2016

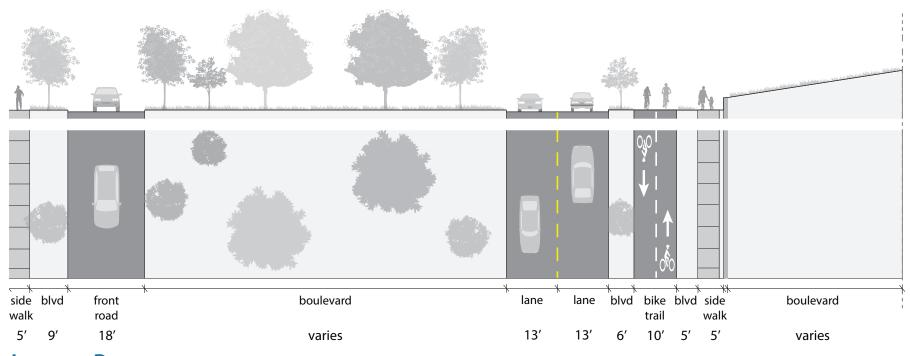
113

5

MAP 26 - JOHNSON PARKWAY EUCLID STREET TO BURNS STREET

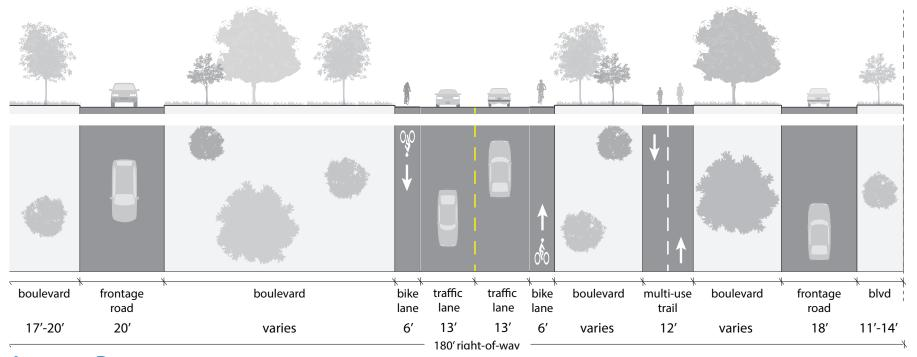


JOHNSON PARKWAY FIGURE 26.3 HUDSON ROAD TO EAST MCLEAN STREET - TRAIL IMPROVEMENTS



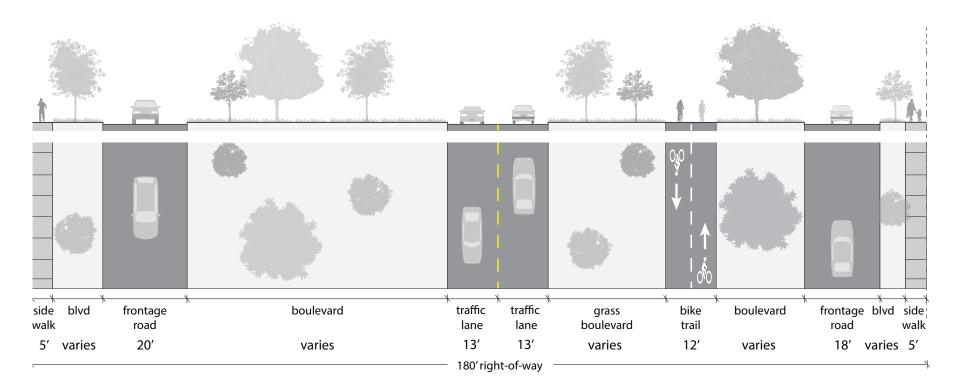
JOHNSON PARKWAY FIGURE 26.3 HUDSON ROAD TO EAST MCLEAN STREET - ROADWAY IMPROVEMENTS





MAP 26 - JOHNSON PARKWAY EUCLID STREET TO BURNS STREET

JOHNSON PARKWAY FIGURE 26.5 EAST MCLEAN STREET TO EAST BURNS AVENUE - TRAIL IMPROVEMENTS



JOHNSON PARKWAY FIGURE 26.6 EAST MCLEAN STREET TO EAST BURNS AVENUE- ROADWAY IMPROVEMENTS

GRAND ROUND PLAN RECOMMENDATIONS 5

GRAND ROUND DESIGN & IMPLEMENTATION PLAN | APRIL 2016

115



July 13, 2016

Kathy Lantry Public Works Director City of Saint Paul 1500 City Hall Annex 25 W. 4th St. Saint Paul, MN 55102

FEDERAL SURFACE TRANSPORTATION PROGRAM BICYCLE AND PEDESTRIAN FUNDING APPLICATION FOR JOHNSON PARKWAY, INCLUDING A SEGMENT OF RAMSEY COUNTY STATE AID HIGHWAY 64

Dear Ms. Lantry:

Ramsey County supports the City of Saint Paul's efforts to secure funding for the segment of the Grand Round that is along Johnson Parkway. We look forward to working with City staff as we finalize the design of the difficult area between Seventh Street and the Union Pacific Railroad bridge to complete this important bike and pedestrian route.

Sincerely,

XI.K_

Director of Public Works/County Engineer

1425 Paul Kirkwold Drive Arden Hills, MN 55112 Phone: (651) 266-7100 www.co.ramsey.mn.us

#



City of Saint Paul

Signature Copy

Resolution: RES 16-1053

File Number: RES 16-1053

Authorizing the Departments of Public Works and Parks and Recreation to submit 14 project applications for federal funding into the 2016 Metropolitan Council Regional Solicitation Program and to authorize the commitment of a 20% local funding match for any project(s) that get awarded federal funding.

WHEREAS, The Departments of Public Works and Parks and Recreation are proposing to submit 14 project applications for possible federal transportation funding in years 2020 and 2021 under the Metropolitan Council Regional Solicitation Process, and

WHEREAS, there is a required twenty percent local funding match to any project(s) awarded to an agency under the Regional Solicitation Program, and

WHEREAS, the projects to be submitted by the City under the Metropolitan Council Regional Solicitation are:

- Freight Connection from Pierce Butler to I-94 via Transfer, Ellis and Vandalia
- University Avenue Reconstruction I35E to Lafayette Road
- Sidewalk Infill, Replacement and ADA Compliance Area Bounded by Maryland-Case-Forest-Duluth
- Tedesco Street Reconstruction University Avenue to Payne Avenue
- Como Avenue Trail Construction Raymond Avenue to Hamline Avenue
- Troutbrook Road Connection Kittson Street to Lafayette/University
- Eastbound Kellogg Boulevard Bridge near the RiverCentre Ramp
- Johnson Parkway Trail (Grand Round) Burns Avenue to Phalen Boulevard
- Bruce Vento Bicycle and Pedestrian Bridge connects Sam Morgan Trail with Bruce Vento Trail
- Pierce Butler East Extension Grotto to Arundel
- Battle Creek to Sam Morgan Regional Trial Rehabilitation
- Arterial Corridor Management (Snelling and Lexington) Implement Technology to Improve Traffic Flow & Safety (Fiber Optics, Detection, ADA Upgrades)
- Safe Routes to School (SRTS) Washington Magnet School Area and Ran-Ham Schools (Cretin, Holy Spirit Elementary and Expo Elementary)
- Lafayette Bridge reconstruction from University to Otsego

WHEREAS, these projects all fall within appropriate funding categories and all meet the conditions and requirements specified for eligibility of federal funding, and so

THEREFORE BE IT RESOLVED, by the Council of the City of Saint Paul to authorize submission of the thirteen project applications for possible award of federal transportation funds through the Metropolitan Council Regional Solicitation Program, and

BE IT FURTHER RESOLVED, by the Council of the City of Saint Paul to authorize the commitment of local funds on a twenty percent match basis for any project(s) awarded federal funding under

the Regional Solicitation Program.

At a meeting of the City Council on 7/6/2016, this Resolution was Passed.

Yea: 6 Councilmember Bostrom, Councilmember Brendmoen, Councilmember Tolbert, City Council President Stark, Councilmember Noecker, and Councilmember Prince

Nay: 0

Absent: 1 Councilmember Thao

 Vote Attested by

 Council Secretary
 Trudy Moloney

Date 7/6/2016

Approved by the Mayor

Chilp B. Colema

Date 7/8/2016

Chris Coleman