# Major Highway Projects

Transportation Advisory Board October 20, 2021



# Major Highway Projects

# Topic requested by TAB members:

- 1. Planning stage or partial funding: Jon Haukaas, City of Blaine
- 2. Highway projects in the Transportation Policy Plan: Sheila Kauppi, MnDOT
- 3. Recently completed highway project: Lisa Freese, Scott County





# 1. Planning Stage or Partially Funded

- Highway 13 Environmental Assessment (Savage to Burnsville)
- Highway 10 Ramsey Gateway
- Highway 212 (Norwood Young America to Cologne)
- Highway 120 (Ramsey/Washington County border)
- Dakota Co 42 Corridor Study
- Highway 77 Study
- Highway 47/65 Planning and Environmental Linkage (PEL)
- Highway 65 PEL
  - Jon Haukaas, City of Blaine





# 2. Highway Projects in the TPP

- I-494 E-ZPass
- Highway 252/I-94
- I-35W Gateway (Roseville to Minneapolis)
- Highway 10 (Anoka)
- Highway 212 (Cologne to Carver)
- Highway 169 (Elk River)
- Rethinking I-94
  - Sheila Kauppi, MnDOT Metro District (TAB Alternate)





# 3. Recently Completed Highway Projects

- I-35W North E-ZPass (Roseville to Lino Lakes)
- I-35W and I-94 Downtown to Crosstown (Minneapolis)
- I-35W Minnesota River Bridge
- I-94 Maple Grove to Rogers (nearly complete)
- Highway 169/Highway 41/Scott Co 78 Interchange (Jackson and Louisville Township)
  - Lisa Freese, Scott Co (former TAC Chair)





# Moving from Planning to TPP to Construction

- Major preservation projects identified by MnDOT through their pavement and bridge models; mobility, safety, multimodal elements added onto preservation projects
- Project identified in a regional prioritization study such as the MnPASS system studies
- Projects funded through the Regional Solicitation
- Projects secure full funding through other sources and request a TPP amendment if adding capacity or an interchange to a principal arterial, or lane of one mile or more to an A-minor arterial

TPP amendment before TAB next month: projects must show consistency with the TPP, public involvement, air quality conformance, and full funding. Then, projects must be amended into the Transportation Improvement Program (TIP).

# **Contact Information**

Steve Peterson, Metropolitan Council Steven.Peterson@metc.state.mn.us 651-602-1819





## **Project Overview**



# The Future of Highway 65

#### Planning and Environmental Study

The Minnesota Department of Transportation and partners are planning the future of Highway 65 from between Bunker Lake Boulevard in Ham Lake and County Road 10 / Mounds View Boulevard in Spring Lake Park.

The primary transportation problems are:

**VEHICLE SAFETY** 



**VEHICLE CONGESTION** 



The secondary transportation problem is:

**WALKING / BIKING ACCESS** 

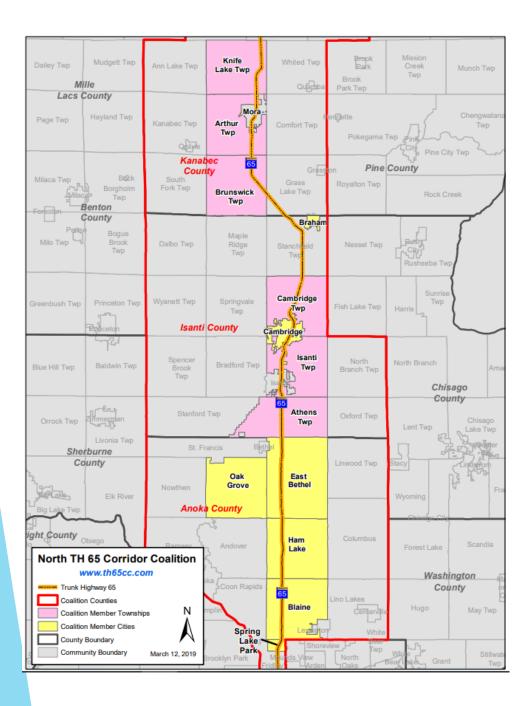


#### **Problems and Considerations**

In Spring 2019, the Highway 65 community identified the primary transportation problems and considerations for the corridor. This shared understanding will guide the development and selection of design options for the future.











### **MnDOT**

Metro District

#### Counties

- Anoka
- Isanti
- Kanabec

### Cities

- Blaine
- Braham
- Cambridge
- . East Bethel
- Ham Lake
- Spring Lake Park
- Oak Grove

### **Townships**

- Arthur
- Athens
- Brunswick
- Cambridge
- Ford
- Isanti
- Knife Lake

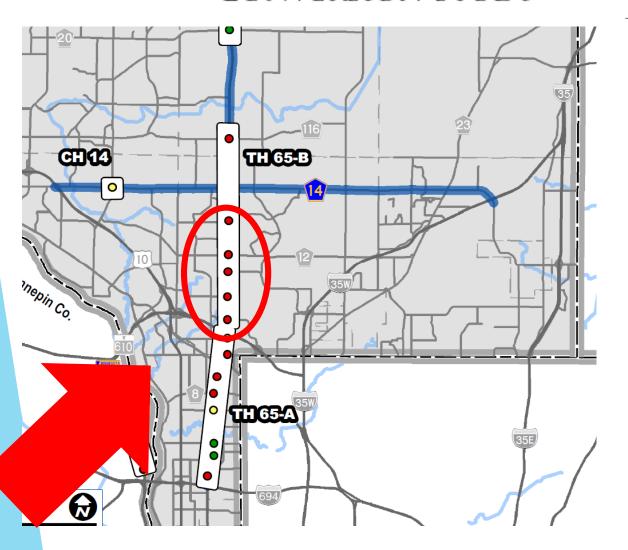


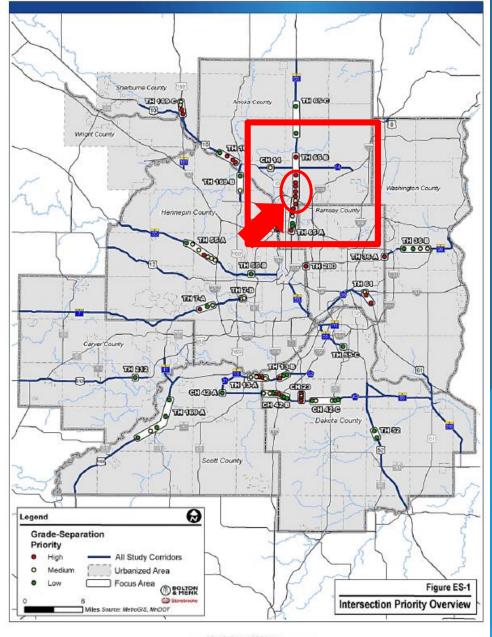
#### PRINCIPAL ARTERIAL

### **INTERSECTION**

### CONVERSION STUDY







INTERSECTION CONVERSION STUDY STATEMENT

February 2017

# Traffic Conditions Map



#### **FUTURE GROWTH BY 2045**

As traffic continues to grow, delays and congestion are expected to worsen.

Wait times on side streets will increase because so much time is needed to move the north-south traffic on Highway 65.

#### How travel times will increase by 2045

#### Southbound

Morning (6-9 am) currently ~22 min



13 Minute Increase

#### Northbound

Evening (3-6 pm) currently ~24 min



16 Minute Increase

#### 2017-2018:

135W @ 95th Ave

= 59,000 AADT

TH65 @ 109th Ave

= 65,000 AADT



# **HIGHWAY 65 CRASH MAP**

Hwy 65 from 81st Ave NE to Bunker Lake Blvd NE



#### **CRASH STATS**



of crashes along the road are rearend crashes.



of crashes are angle crashes.



Approximately 43% of all crashes occur during peak traffic periods. Of the peak-period crashes, 32% occur from 3-6pm.



69% of crashes occur during daylight hours and 76% of crashes occur on dry road surfaces.

#### **LEGEND**

Roadways

City Boundaries

Signalized Intersections with backup delays greater than 100 seconds (LÓS F)

Number of crashes with fatalities (K), number of crashes with severe injuries (A)



Number of crashes with fatalities (K), number of crashes with severe injuries (A); Fatality + Severe Injury Crash Rate higher than Critical Rate

Critical Rate is a calculated statistical rate that determines whether crashes are significantly higher than averages on similar facilities.

#### Number of Total Crashes

HIGHWAY 65 ROADWAY

5 - 20

20 - 50

>50

Crash Rate higher than Critical Rate

#### INTERSECTIONS

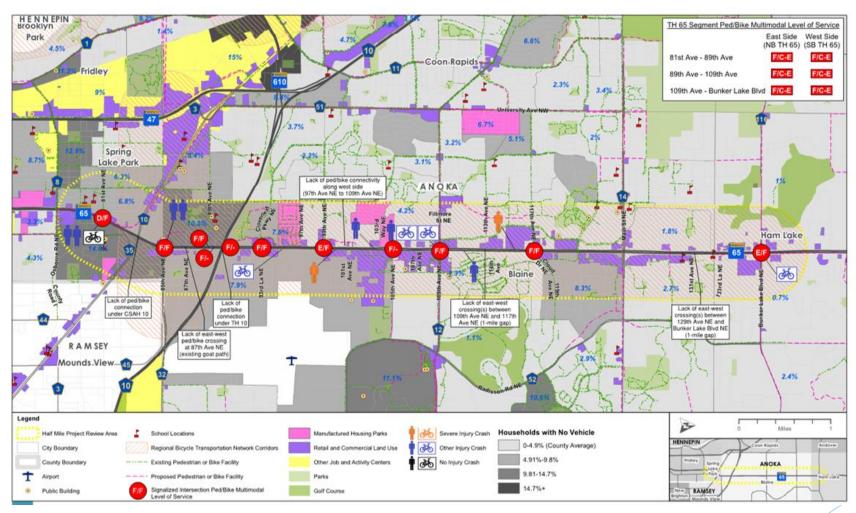
#### Number of Total Crashes

5 - 20

20 - 50

Crash Rate higher than Critical Rate

# Hwy 65 - Bike & Pedestrian Crash Map





# Calls for Service on Hwy 65

From 2013-2017 (five years)

953 reported crashes from 81st to Bunker Lake Blvd.

1,000 calls for service in the past eight years

- 946 were in the past seven
- Calls were related to road and driving altercations, congestion related driving behavior

Thus far in 2021

> 102 accidents, 270 traffic citations



# **Planning and Environment Linkages**



# What is PEL?

Planning and Environment Linkages (PEL) is a valuable tool for creating efficiency in transportation project development and supporting agencies to accelerate project delivery.

- Minimize Duplication of Effort
   Enhanced Community
- Documentation
- Decisions & Analysis to inform
   Improved Relationships & **NEPA**
- Involvement
  - Coordination

#### The FAST Act & PEL

The Fixing America's Surface Transportation Act (FAST Act) continues efforts to streamline project delivery:

- » Efficient environmental reviews for project decisionmaking (Section 1304),
- » Integration of planning and environmental review (Section 1305), and
- » Development of programmatic mitigation plans (Section 1306)
- » Learn more about the FAST Act at environment.fhwa.dot.gov/legislation/ authorizations/FASTact.aspx

#### One Federal Decision & PEL

In accordance with Executive Order 13807, USDOT and other Federal departments signed a memorandum of understanding in April 2018 to implement a process that delivers environmental reviews and authorization decisions for major infrastructure projects as One Federal Decision (OFD).

A key goal of OFD is to reduce the average time to complete environmental review processes to two years. Using a PEL approach can facilitate this accelerated review process timeline.

» Learn more about OFD at environment.fhwa.dot.gov/nepa/oneFederal\_decision.aspx

# **Environment & Community**

#### **ENVIRONMENTAL & COMMUNITY RESOURCES: WHY THEY MATTER**

The Planning and Environmental Linkages (PEL) study identifies transportation issues AND environmental concerns along a road. Since PEL studies are used to make planning decisions and identify/prioritize future projects, it is important to understand the developed and natural environments within which these changes may be made. Based on previously completed studies of the road and an existing conditions analysis recently completed for Highway 65, the PEL Study will specifically address the following environmental and community resources:



Commercial/Retail



High Concentration of Low Income and Minority Populations



Publicly-owned Recreation Area



Wetlands



Floodplains



Contaminated Properties



#### **Vehicle Safety**

Does it reduce the number and severity of crashes?



### **Vehicle Congestion**

Does it improve travel time & decrease delay compared to doing nothing (today and 2040 conditions)?





#### Walking/Biking

Does it improve access and safety?

### **Evaluation Process**

### Level 1 Analysis

- Identify the universe of alternatives
- Yes/No screening
- Drop alternatives with fatal flaws

### Level 2 Analysis

- In-depth analysis on remaining alternatives
- Evaluation criteria
- Recommend alternatives that BEST address the primary problems

### Level 3 Analysis

- Assemble two to three corridor-wide alternatives
- In-depth analysis on corridor-wide alternatives
- Evaluation criteria
- Results of analysis included in final PEL study to guide future decision making

### PEL Identified Alternatives




# What happens after the study?



Identify funding



Environmental review & design



The PEL study helps to



Construct projects

2021

2022

2024

### **Funding Secured:**

City of Blaine - Capital Improvement Program

\$ 2,000,000

2020 State Grant to Anoka Co

\$ 1,500,000

• Environmental Review & Preliminary Design

Met Council TAB Regional Solicitation

\$10,000,000

Strategic Capacity 2024

MnDOT Highway Safety Improvement Program (HSIP) \$ 1,530,000

• East side Frontage Road Improvements 2022

MnDOT Local Partnership Program (LPP)

\$ 624,000

West side Frontage Road - 99<sup>th</sup> to the north

2021 Transportation Bonding Bill

• TH65 NEPA & Prelim Design, R/W

\$ 7,000,000

### **Funding Requested:**

**US Senate Community Directed Projects** 

\$40.7M Construction Funding Request

2022 Transportation or Capital Investment Bonding Bill TH65 Construction Cost Gap Funding:

• 99<sup>th</sup> Ave - 2024 \$18,000,000

• 117<sup>th</sup> Ave - 2024-2026 \$25,000,000

• 109<sup>th</sup> Ave - Future Anoka County Requests



# **Additional Funding:**

- Request Trunk Highway Bonds every Year til Secured.
- Reapply for MN Freight Program Grant Program
- Corridors of Commerce Grant Program
- Federal Requests
  - Direct Legislation Request
  - USDOT TIGER and/or BUILD Grant programs
  - USDOT INFRA Grant



It is critical that we make the first one a SUCCESS







# Rethinking I-94 and Related Initiatives Update

Transportation Advisory Board (TAB)

October 20, 2021



# MEPA/NEPA

# Rethinking I-94 MEPA/NEPA Process Update and Schedule



#### **Scoping**

- Combined MEPA/NEPA process
- First step in environmental process
- Establishes purpose and need for project, evaluation criteria to be used, additional goals, project limits
- Evaluates universe of alternatives
- Recommends a range of alternatives to be further evaluated in the Tier 1 EIS document, including No-Build
- Documents produced:
  - Scoping Document / Draft
     Scoping Decision Document
  - Scoping Decision Document

#### Tier 1 EIS

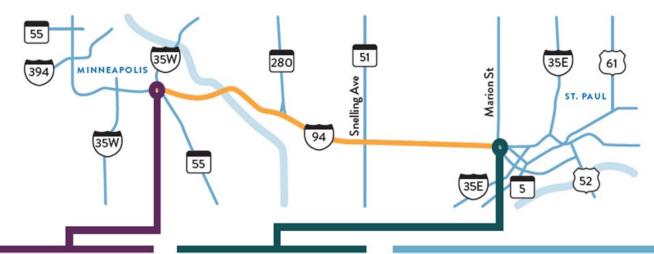
- Combined MEPA/NEPA process
- Second step in environmental process
- Refines a more detailed examination of alternatives and impacts is undertaken
- Establishes a preferred mainline alternative and a range of potential alternatives at access and/or frontage road locations
- Recommends a program of projects to be carried out in Tier 2 documents
- Documents produced:
  - Draft Tier 1 EIS
  - Final Tier 1 EIS
  - Record of Decision

# MEPA/NEPA



#### Activities to date:

- Published notice of intent (NOI)
- Identified and engaged Cooperating and Participating agencies
- Draft logical termini



#### **WESTERN END**

This location was identified due to current investments and improvements and active construction west of the I-35W interchange. This location is also at a system to system connection, where travel patterns can split and change based on origins and destinations served.

#### **EASTERN END**

Terminating at Marion
Street ends just prior to
the system to system
connections where the
travel patterns split, and
change based on origins and
destinations served.

### AREAS BEYOND THE TERMINI

MnDOT recognizes the concerns from partner agencies about areas to the west and east of the proposed logical termini that were a part of Rethinking I-94 Phase 1. MnDOT is committed to working with its partners to develop scopes of work for studying I-94 in greater detail from I-35W/TH 55 to the northern limits of the City of Minneapolis at Broadway Avenue, as well as from Marion Street to TH 61 in Saint Paul.

# MEPA/NEPA - Scoping



# MEPA/NEPA - Scoping

#### Activities to date:

#### **Transportation Needs:**

- Pavement, bridge, retaining wall, and infrastructure condition
- Safety on I-94 and intersecting streets
- Mobility
- Walkability and bikability
- Drainage capacity

Purpose Statement: Projects within the Rethinking I-94 program will accomplish the following -

- Improve asset conditions of I-94 bridges, pavement and supporting infrastructure
- Enhance safety for people and goods on, along, and across the I-94 corridor
- Improve mobility for people and goods on, along and across the I-94 corridor



### Activities to date:

Draft evaluation criteria

Categories shown in italics will be evaluated only in the Tier 1 EIS Phase (not in Scoping Phase).

# MEPA/NEPA - Scoping



#### Primary Needs

- Infrastructure Condition
- Safety/Crashes
- Mobility



#### Secondary Needs

- Drainage Capacity
- Walkability/Bikeability
- Safety on Intersecting Streets



#### SEE Impacts

- Environmental Justice
- Historic/Archaeological
- Section 4(f) Resources
- Section 6(f) Resources
- Contaminated Properties
- Right of Way
- Water Pollution/Stormwater
- Air Quality
- Noise
- Threatened & Endangered Species
- Wetlands
- Floodplain
- Flooding



#### Goals & Livability

- Sense of Place
- Equity
- Economics
- Health and the Environment
- Connections



#### Additional Considerations

- Cost
- Maintenance
- Consistency with Regional Plans



#### Activities to date:

Draft goals

- Incorporate the livability framework through the process to identify opportunities for establishing a sense of place, community connections, economic vitality, equity, safety, trust, and a healthy environment for the communities that live, work and play along I-94 between Minneapolis and St. Paul
- Develop and execute a community-based approach focused on reconnecting neighborhoods, revitalizing communities and ensuring residents have a meaningful voice in transportations decisions that affect their lives

# MEPA/NEPA - Scoping



# MEPA/NEPA - Scoping

#### Activities to date:

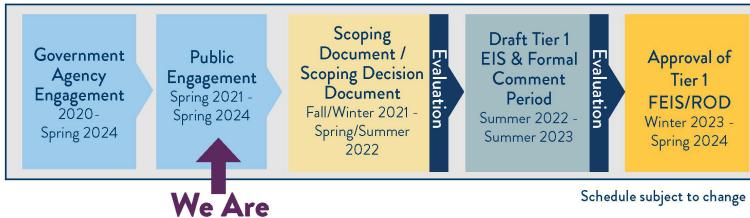
- Generating/identifying potential ideas to be considered as part of an alternative
- Testing of some ideas to be considered as part of an alternative
- Agency and community engagement



### Overall Project Schedule



#### **Environmental Process**



Here

Schedule subject to change

### Schedule



# Rethinking I-94 Livability Initiative




Community members are interested in issues beyond the freeway

What We Learned in Phase 1 of Rethinking I-94

Community members value involvement early and continuously, and want accurate, timely information

Community members want their values and visions to be reflected in designs



## Livability Initiative & Rethinking I-94 Project Process: Parallel Paths

# By making Livability a separate initiative from Rethinking I-94 NEPA Process

- \* Addresses impacts not within the normal environmental project activities
- \* Addresses matters beyond traffic safety, speed and reliability
- \* Consistent with MnDOT facilitator and partner
- \* Collaborative in nature
- \* Replicable for other projects

























### Livability Initiative Pillars

- Health and Environment
- Economic Vitality
- Sense of Place
- Safety
- Connectivity
- Equity
- Trust



# Translation of Livability Principles

- Develop Livability Papers around each "Pillar" of Livability to provide background, current practices and develop recommendations.
- Utilize community leaders to build a pilot workshop series
- Each livability workshop was based around an individual livability pillar
- Seek input on proposed livability recommendations from stakeholder groups



## Livability Initiative Goals

Develop policy recommendations to guide evaluation criteria for Rethinking I-94 environmental process

Establish a process to guide future MnDOT Metro major project design and development in the future



# Rondo Land Bridge



## Rondo Land Bridge

The Rondo Land Bridge is an effort being undertaken by a community-based organization.

Funding has been identified to flow through MnDOT to ReConnect Rondo.

The proximity and shared airspace with MnDOT facilities will required close coordination.

It is not a MnDOT project.



## Rondo Land Bridge

### Yes, the land bridge is a big undertaking

Pre-Planning: Phase 0	Amount
Community Planning & Engagement	\$200K
Assessment & Analysis, Environmental & Master Planning	\$3.6M
Organizational & Ecosystem Capacity Building	\$1.2M
Anti-displacement/Restorative Development Modeling	\$1.2M
Total	\$6.2M

Construction: Phase 1, 2 & 3	Amount
Bridge & Infrastructure (Land/Roadway Bridges)	\$247M
Building, Utilities & Park & Open Space	\$167M
Design & Engineering	\$45M
Total	\$459M







### Thank you

# For any questions, please feel free to contact:

- Sheila Kauppi MnDOT Metro Deputy District Engineer
  - Sheila.Kauppi@state.mn.us
  - **612.499.9923**

Project website: Rethinking I-94 - MnDOT (state.mn.us)

# TH 169 & TH 41 Project: Implementing a Shared Vision

LISA FREESE | SCOTT COUNTY

**Transportation Services Director** 

Transportation Advisory Board - October 20, 2021







### TH 169 & TH 41 Interchange Project

Jackson & Louisville Townships Scott County, MN

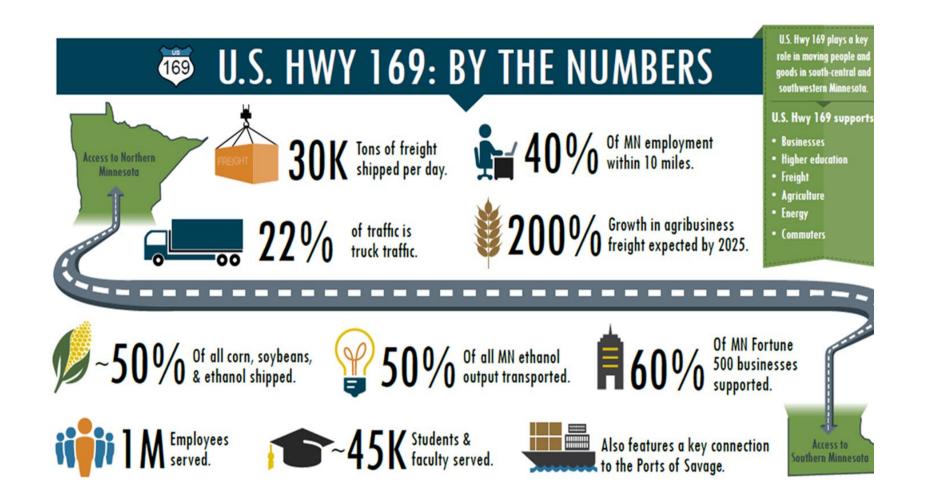
### **Project Goals:** Mobility, Safety, Access Management Economic Development

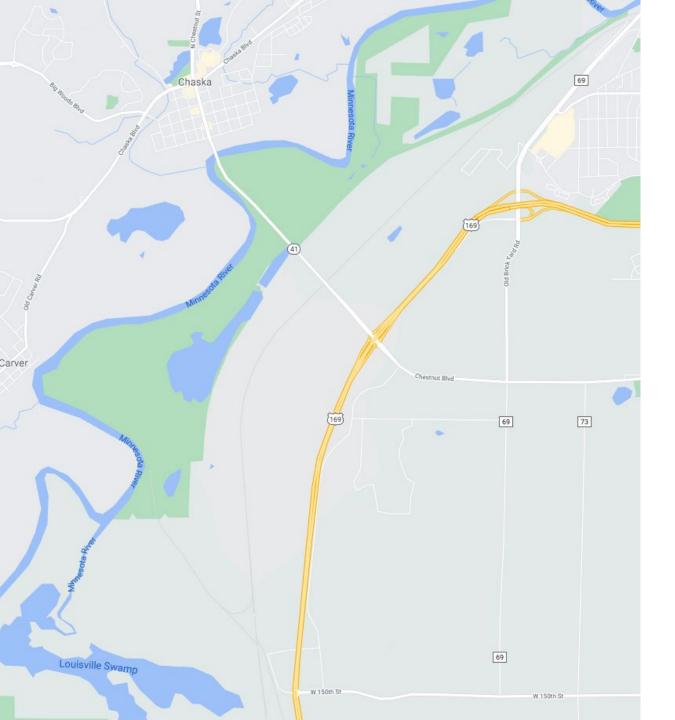
Project Scope: Diverging Diamond Interchange at TH 169 and TH41/CH 78 including pedestrian trails and noise walls, Trails, hybrid Interchange at CH 14 including one mile of new county roadway, 3 miles of frontage road system, stormwater and drainage improvements, an improved at-grade rail crossing, expansion of CH 78 from 2 to 4 lanes, replacement of Box Culverts at Pica Creek, project included 22 access closures (20 commercial or residential driveways & 2 public roads)

# Why this is an important regional project:

- TH 169 in an important interregional corridor connection Mankato and greater Minnesota to the Twin Cities.
- TH 41 is a major river crossing carrying 20k trips daily across the river.
- TH169 is an important freight corridor carrying nearly 20 percent truck traffic through this intersection which is the 3<sup>rd</sup> busiest intersection in Scott County.
- In the fall, TH 169 becomes a major destination to visit orchards and other seasonal attractions.

### The TH 169 Regional Corridor Context



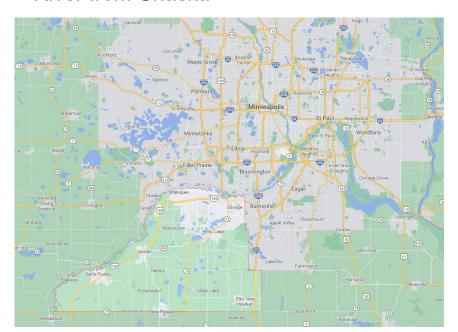


### **Project Location**

Scott County, MN

- Jackson Township
- Louisville Township

South of Shakopee, across the Minnesota River from Chaska



## **Project Context**

- First signalized intersection on TH 169 south of I-494
- Connection to a regional river crossing (TH 41)
- High percent of heavy commercial traffic
- Multiple at-grade intersections and driveways
- Crash rates above statewide average and critical crash rates
- Long-term vision for a major regional river crossing – study completed within the previous 5 years
- Variety of land uses and special events





### **Project Area Context**

- Three manufactured home communities within vicinity of the project
- Mining multiple gravel pits
- Railroad
- Landfill
- US Fish and Wildlife and DNR properties
- Bluff area and drainage
- Renaissance Festival
- Uncompleted remnant activities from TH 169 and CSAH 69 project
- Rural Industrial Area
- City of Shakopee Proposed Annexation
  Area



# Planning and Previous Studies

- Multiple studies (state and county-level) identified TH 169 as a freeway in the project area since about 2000
- County's long-range transportation plan identified capacity and safety issues
- MnDOT completed a Tier 1 EIS for a regional river crossing in the area, but no funding for that level of investment has been identified
- 169/41 intersection interchange need identified in 2013 Regional Congestion Mitigation Study-no funding
- MnDOT Planning Pavement project with Reduced Access Intersections through this Segment
- In 2014 the business community reacted and hired a consultant to develop alternate plans
- County applied further developed vision and applied for regional solicitation in 2014 (169/41) & 2016 (CH 14)



## Scott County Decision to Lead

- Multiple plans called for improvements in the project area and local residents, businesses and elected officials were demanding something be done due to ongoing congestion and safety problems.
- MnDOT did not have enough money to initiate a large-scale investment in this location. The Metro District had a long list of other investments it needed to make in the region. Smaller investments were identified and budgeted.
- A future regional river crossing on TH 41 was at least 20+ years into the future.
- Development pressure in the area was pushing the city of Shakopee to discuss annexing the townships to accommodate residential and commercial development. Expanded mining operations and industrial developments in the townships needed supporting infrastructure.
- Scott County had a new transportation funding source through a local sales tax that could be used to help fund larger projects on the state highway network.

### **Partner Agencies**

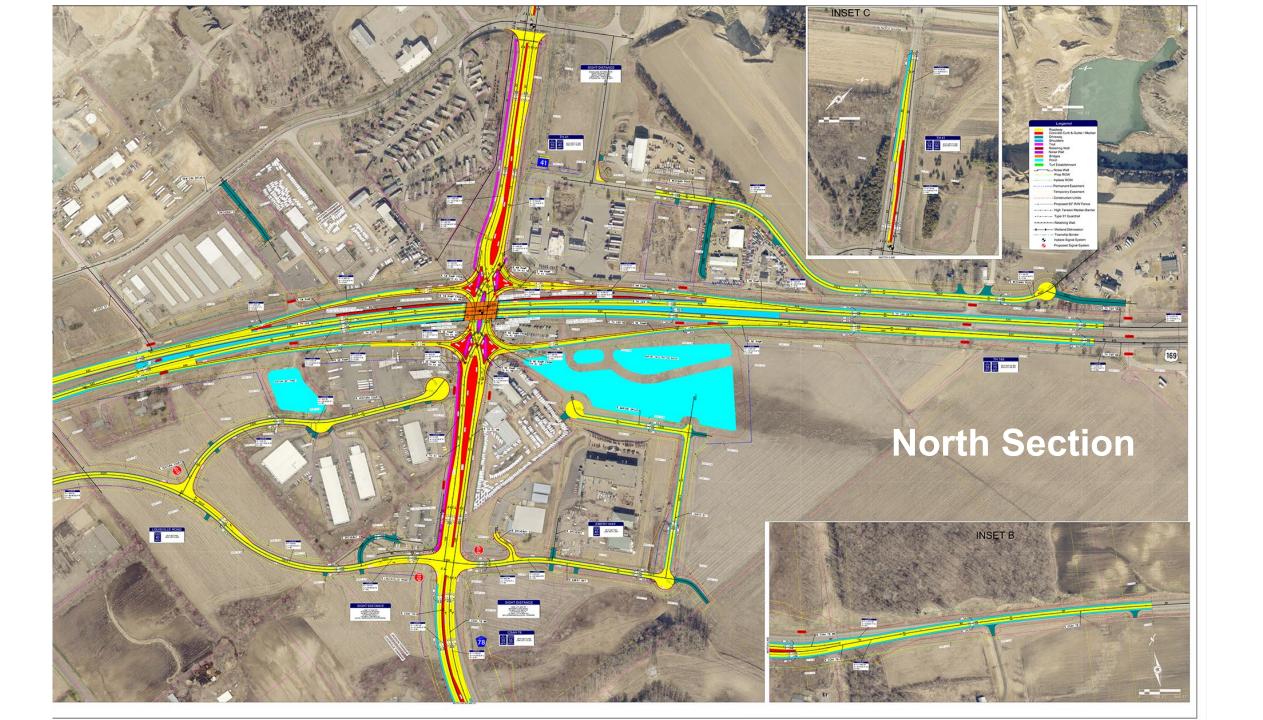
- Scott County project proposer and lead agency
- Minnesota Department of Transportation (MnDOT) –
  partner agency, owner of roadways (TH 169 and TH 41)
  included in the project. Provided bridge and construction
  services and funding for the project
- MnDOT State Aid administered project elements related to state and federal standards
- Jackson and Louisville Townships communities in which the project was located and provided input on project development
- Federal Highway Administration (FHWA) approved use of federal funds for the project and contributed to its development and was the official liaison to the US DOT

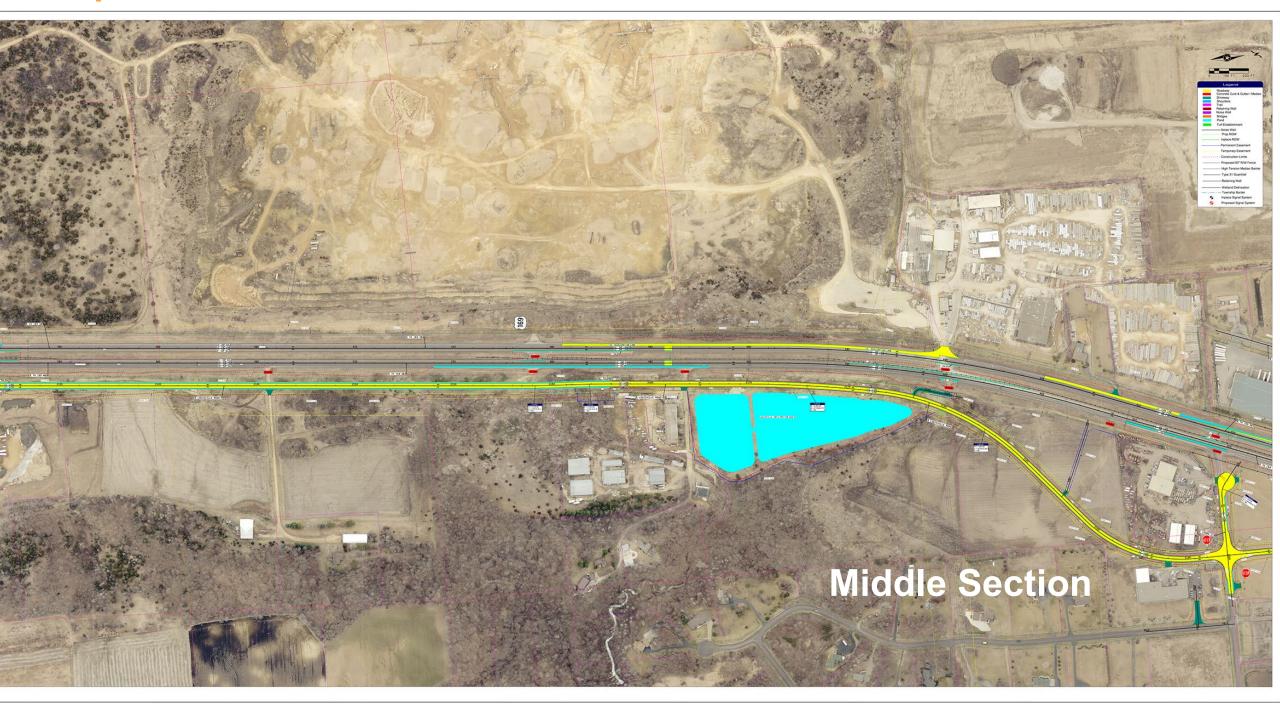


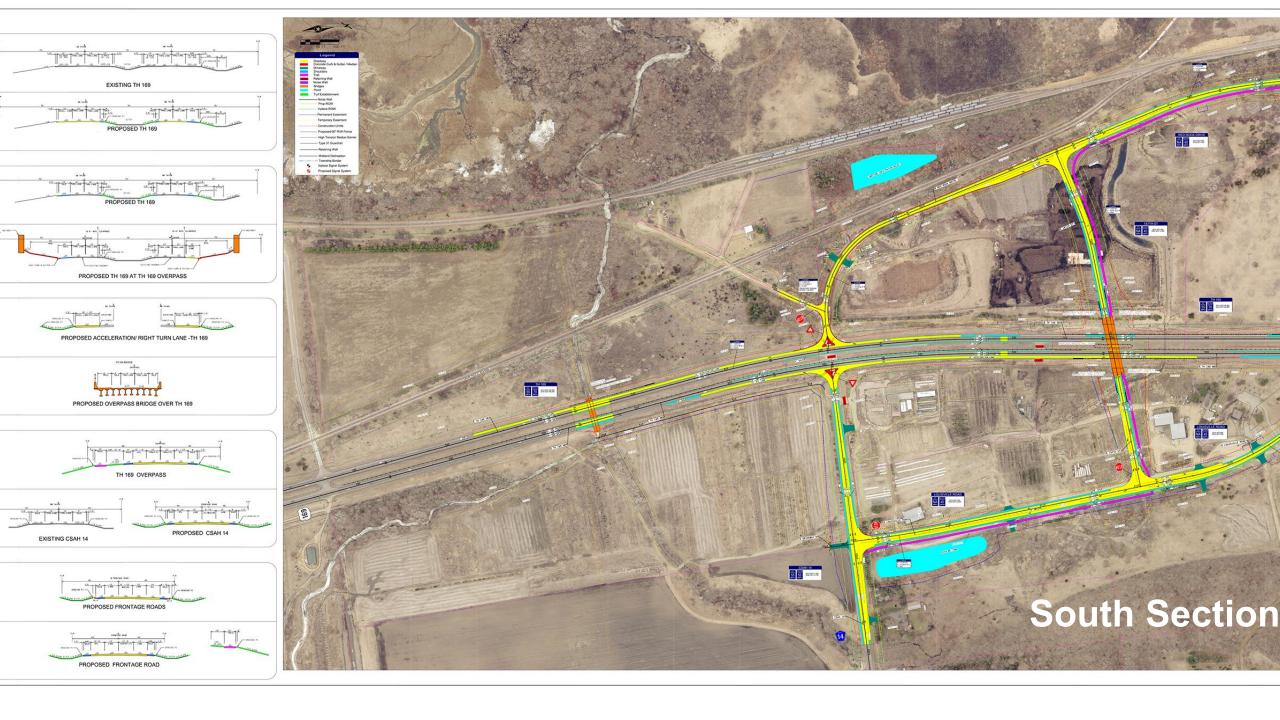
### **Project Challenges**

- County-led project on two trunk highways
- Funding multiple sources, shortage of resources, differing deadlines and allowable uses
- Project doubling in size halfway through the process
- Bluff drainage and flooding were brought into the "new project"
- Public engagement
- Changing environmental document type
- Construction staging with trucks and major events











# Key Project Activities / Tasks

- Project management
- Grant management
- Agency coordination
- Public engagement- Business & Residents
- Traffic operations and safety
- Environmental investigations and documents
- Preliminary and final design
  - Road
  - Bridge
  - Drainage
  - Trail
- Right of way (property) acquisition
- Visualizations
- Construction

### **Public and Agency Involvement Tactics**

- Multiple open house meetings
- Multiple business only meetings
- One-on-one meetings with residents and businesses
- Meetings with elected officials
- Newsletters
- Project website
- Materials in multiple languages
- Door hangers
- Visualizations
- Noise meeting on-site
- Taking advantage of dumb luck
- Property acquisition meetings



# Public and Agency Engagement – Environmental Justice Populations


- Three Environmental Justice (EJ) neighborhoods
- Challenges with adjacent neighborhoods
- Trust issues
  - Regional river crossing Tier 1 EIS raids following public meetings
- Efforts to overcome trust issues
  - Met with owners of manufactured home communities to seek input
  - Prepared materials in multiple languages
  - Provided translators at meetings
  - Thoughtfulness in meeting locations
  - Incorporation of food at events



### Agency Collaboration –

### MnDOT and MnDOT State Aid Contributions

- Funding
- Bridge design
- Construction inspection
- Meetings other agencies, elected officials, public
- Plan review
- Public engagementEnvironmental document review
- Value engineering
- Assistance with FHWA coordination
- Railroad coordination
- Funding contribution for construction
- Project administration
- Construction communications & business liaison consultant



### **Agency Collaboration**

### **FHWA Contributions**

- Meetings
- Plan review
- Environmental document review
- Value engineering participation
- · Grant administration assistance

### **Jackson and Louisville Township contributions**

- Meetings
- Plan review
- Public engagement
- Dealing with construction impacts
- Jurisdiction turnback of frontage roads

#### Other agency involvement

- Watershed
- Scott County Environmental Services
- Scott County Parks
- Scott County Right of Way
- Coordination with Carver County and the City of Chaska
- Coordination with the City of Shakopee







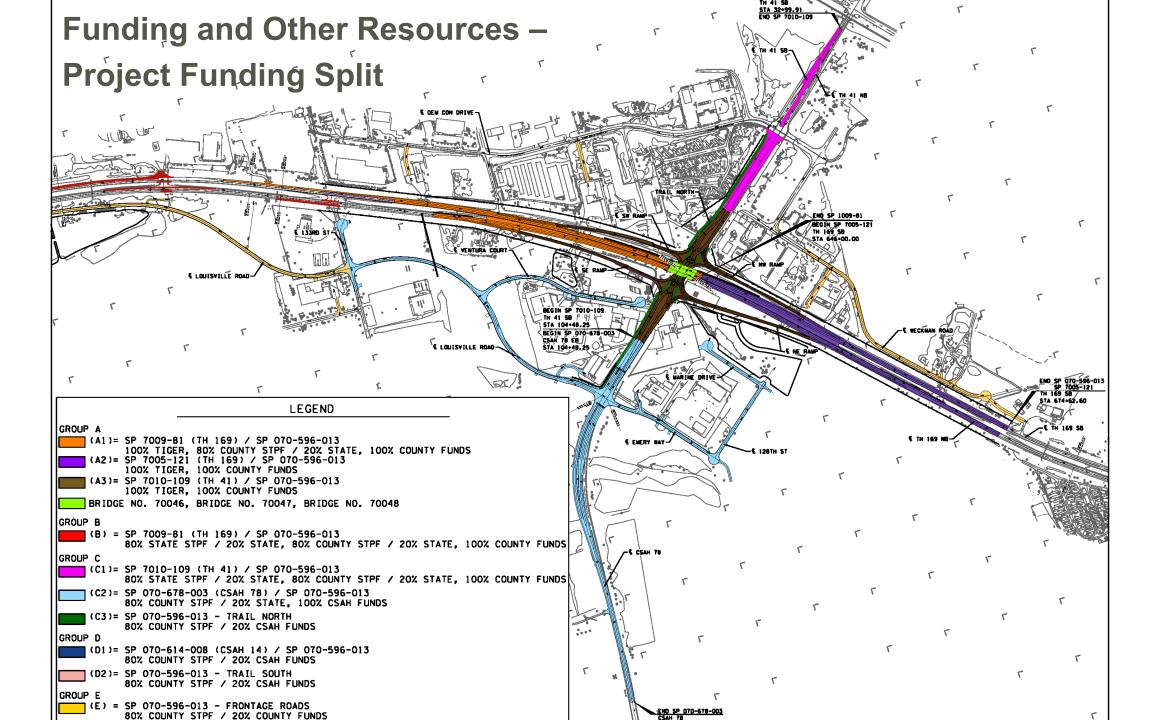
# Funding and Other Resources

- Grants Scott County applied for regional, state and federal grants and received:
  - Regional solicitation (2 grants)
  - TED
  - TIGER
  - Reallocated federal funding from another regionally funded project (CH42 & TH13)
- MnDOT contributions
  - Direct money
  - Bridge design
  - Construction inspection
  - Grant support



# Funding and Other Resources

- Challenges of multiple funding sources
  - Differing and overlapping uses
  - Differing deadlines needed to advance the project a year due to one funding source
  - Secured TIGER grant halfway through the design and environmental process – which doubled the size of the project, but still had to meet the advanced project deadline
  - Impacts construction payment and pay items
  - Paperwork and monitoring requirements
    - Some measures need to be collected and monitored years after construction



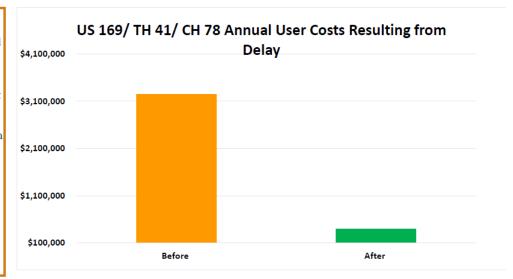


### Delivering What Matters Transportation



#### About this measure:

Travel delay costs are calculated by multiplying the estimated delays to personal travel and truck travel caused by the delay from congestion by the unit cost (\$/hr) of travel time. The delay reduction from the project resulted in \$2,850,000 savings in annual user costs.



Source: Clear Guide Traffic Data/MnDOT and USDOT Benefit Cost Methodology Guidance

#### Why does this matter?

Mobility along roadways ensure the efficient and safe movement of goods and people on the roadway network with in Scott County. Mobility is tracked by indicators such as travel time or elimination of segments or points that cause timely delay. Mobility is often used as an economic development indicator; the greater the growth of a community impacts its access to transportation options which in turns impacts mobility. In Scott County, we continue to strive to improve mobility for our residents and businesses by strategic projects addressing capacity issues.

Tracking these indicators allow us to monitor the success of these investments.

# Project Outcomes: Mobility



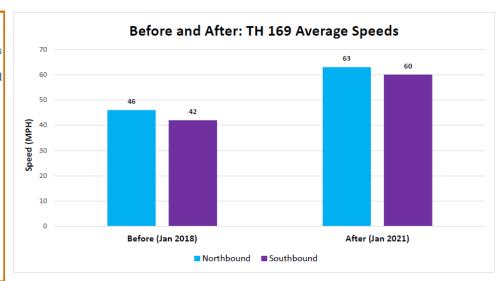
## Delivering What Matters Transportation



#### About this measure:

This measure reviews speeds in the before condition to understand typical congested conditions on northbound and southbound 169 resulting from the traffic signal.

No congestion was observed after construction was completed, so speeds are assumed to be at or near free-flow at the newly posted speed limit of 65 mph.

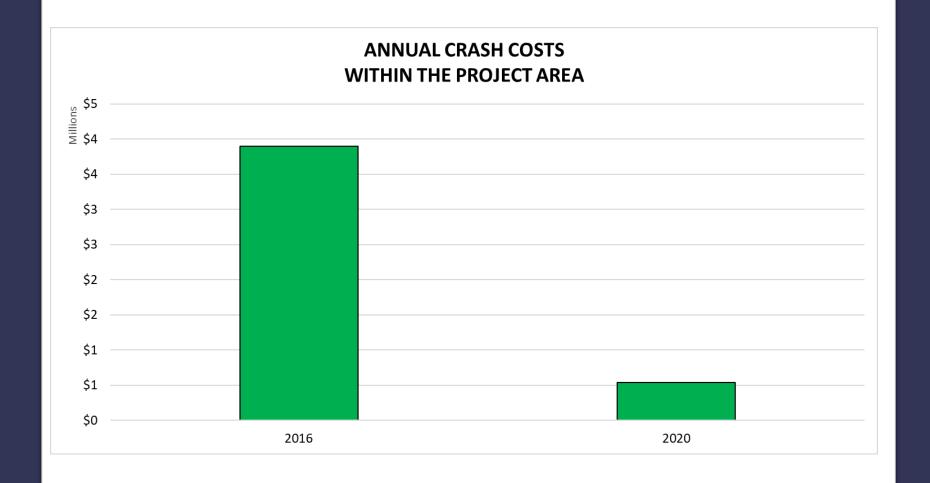


Source: Iteris Clear Guide Data Set

### Why does this matter?

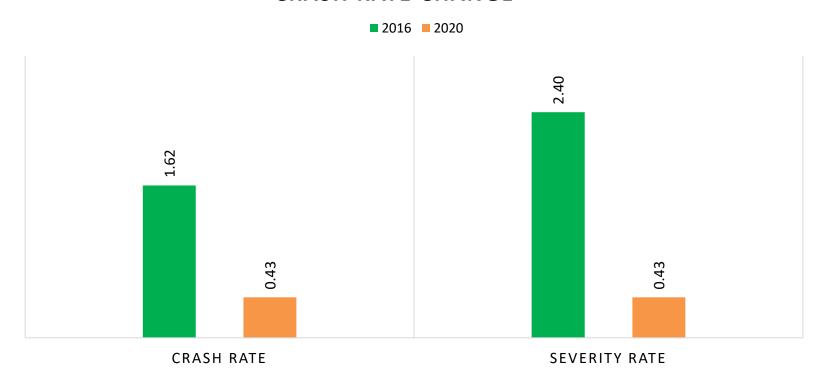
Mobility along roadways ensure the efficient and safe movement of goods and people on the roadway network with in Scott County. Mobility is tracked by indicators such as travel time or elimination of segments or points that cause timely delay. Mobility is often used as an

# Project Outcomes: Mobility

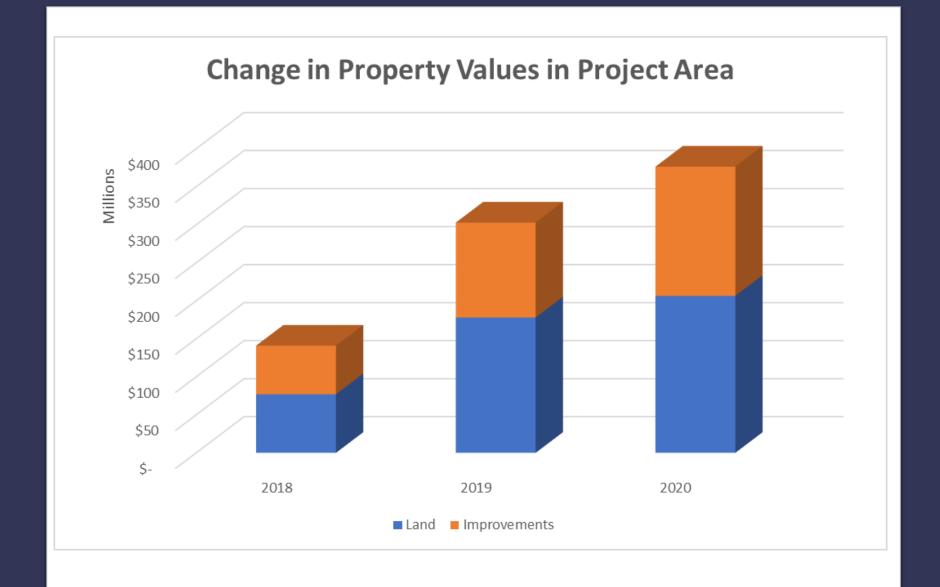


### Project Outcomes: Safety

### US 169 & TH 41 INTERSECTION AREA CRASH RATE CHANGE



### Project Outcomes: Safety



Project
Outcomes:
Economic
Development



# Questions?

Lisa J. Freese, AICP

Transportation Services Director Scott County

lfreese@co.scott.mn.us 952-496-8363

